Welcome to Berry Hill Mansfield, Nottinghamshire



Travel Information Pack





A new home means new beginnings...

Now is the perfect time to explore your local travel options. Whether this means a change to your commute or finding the best way to the shops, this pack has the information you need to make the right travel choice for you. Using sustainable transport is a great way to make this change. It can get you from A to B quickly, save you money, improve your health and cut your carbon footprint.



Did you know?

 Walking and cycling releases "feel good" chemicals to improve your mood, self-esteem, and energy levels – and then there's all the physical health benefits too!

• Catching the bus or train gives you the chance to read a book, catch up on your emails or watch Netflix. Could you do that if you made the same journey by car?

• Giving a lift to a friend is more sociable and cheaper than driving alone.

Berry Hill Local Links Map

Designed exclusively for Berry Hill residents, this handy guide will help you make the most of your local travel options.

Walking and Cycling K 🐔

Whether you want to walk or cycle in your leisure time, or cycle to work, then check out the network of routes in and around Berry Hill. Local walking and cycling maps are provided in this pack, with more information online at:

- Walk 4 Life: <u>www.walk4life.info</u>
- Sustrans National Cycle Network: <u>www.sustrans.org.uk/map-ncn</u>
- Cycle Streets: <u>www.cyclestreets.net</u>



Bus and Rail 🛛 🛱 💂

Berry Hill has its own bus service - check out the Berry Hill Flyer Bus Service leaflet in this pack to find out more!

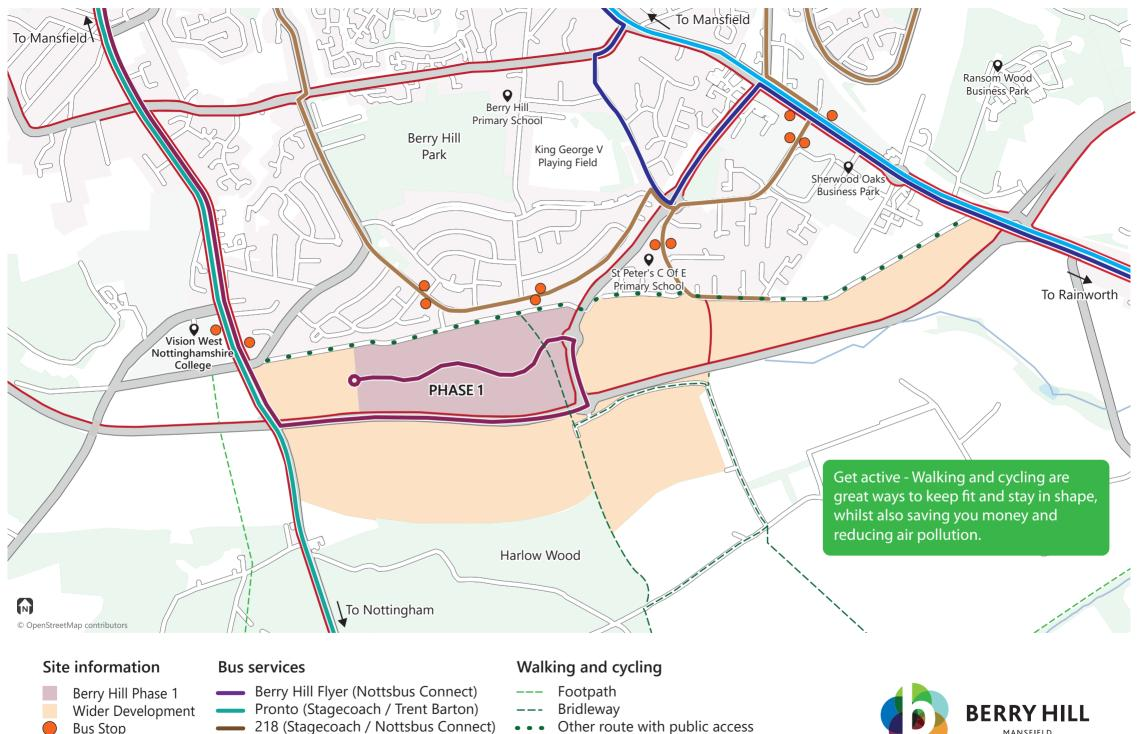
Stagecoach and Trent Barton operate the wider network of bus services in the local area, and if you're travelling further afield then Mansfield train station is located next to the bus station in Mansfield town centre.

Find out more about these bus and rail services within this travel pack, but for the most up-to-date information on routes, timetables and fares, check with the service operator:

- Stagecoach: 0345 605 0605 / <u>www.stagecoachbus.com</u>
- Trent Barton: 01773 712265 / www.trentbarton.co.uk
- National Rail Enquiries: 03457 48 49 50 / www.nationalrail.co.uk
- Traveline: 0871 200 22 33 / www.traveline.info

Taxis 🚔

For when you need to go from door-to-door in a hurry, Mansfield has plenty of local taxi companies to choose from. Search for one online or ride with Uber!



• • •

Off-road cycle facilities within highway corridor

27 / 27x (Stagecoach)

28 / 28B (Stagecoach)

MANSFIELD

- Bus Stop
- 0 Point of interest

CYCLING AND WALKING



In this section:

- Travel Choice introduction to walking and cycling
- Travel Choice local cycling map
- Route 6 Cycle services Berry Hill offer
- Bike register

Cycling and Walking

'Active' modes of travel have exploded in popularity over the last few years. Here's why so many people are saddling up and striding out...

- Live longer
- Earn that treat
- Save the planet
- £500 p.a. fuel saving

Halve your risk of heart disease and cancer.

Burn 100 calories per mile you travel and get fit for free.

Do your bit to improve the air we all breathe.

Save it now and spend it later.

Get started

What are you waiting for? Download local walking and cycle route maps from **www.nottinghamshire.gov.uk/travelchoice**

Need that extra confidence boost?

Struggling to get started?

Check out local cycle training courses, or join a guided walk.

Need help getting kitted out?

Local bike and outdoor shops are a great source of advice and inspiration.

Looking for more information about these options?

www.nottinghamshire. gov.uk/travelchoice

Different ways to travel in Notts

Cycle safety

Top tips for safer riding:

- Keep your bike in good working order, particularly the brakes, steering and tyres.
- Always keep a look out for possible hazards. It is best to ride around any obstacles if possible, but try to avoid any sudden, sharp movements.
- Look all around before moving off. When changing direction, look behind and if safe, signal clearly before turning.
- Be especially careful when leaving a cycle route as most cycle accidents happen when cyclists rejoin moving traffic.
- If you are unable to avoid a roundabout or busy junction and are unsure how to tackle it, get off your bike and walk across.
- Be safe, be seen. Wear something fluorescent during the day or reflective at night. At night and in poor light make sure your front and rear lights are lit and that your red rear reflector can be seen. It is against the law to cycle at night without lights.
- Plan your route ahead, note any possible hazards and think about how you will overcome these.
- Cycle training can help your confidence and skills.
- Invest in a good quality solid lock and always use it whenever you park your bicycle.
- Cycle helmets can reduce the possibility of serious head injury, providing that they are worn correctly, although they will not stop you having an accident.
- When using shared paths please give way to pedestrians, wheelchair users and horse riders. Be prepared to slow down and use your bell to warn people on foot.

Additional cycling safety advice can be found on the Nottinghamshire County Council website: www.nottinghamshire.gov.uk/transport/ road-safety/cyclists-road-safety

Cycling organisations

Sustrans

century.

0115 853 2948 www.sustrans.org.uk

Sustrans is a practical cycling charity co-ordinating the building of the National Cycle Network. National Routes 6, 15 and 64 across Nottinghamshire.

National Byway 01372 464 666 www.thenationalbyway.org

The National Byway is 3,200 mile signed leisure cycle routes around England and parts of Scotland and Wales on lightly trafficked rural lanes and guiet routes.

Cycling UK 01483 238 301 www.cyclinguk.org

Cycling UK has been devoted to encouraging cycling in Britain and the protection of cyclists for over a

This publication can be made available on request in alternative formats and languages.

Whilst every effort has been made to ensure complete accuracy of this information, Nottinghamshire County Council cannot be held responsible for any problems caused by errors or changes in the information. We would, however, welcome notification of any errors that may have crept in, so that these can be corrected for any subsequent editions.



County Council

W nottinghamshire.gov.uk/ travelchoice **T** 0300 500 80 80 Transport Planning and Programme Development Team Nottinghamshire County Council **Nottinghamshire** County Hall, West Bridgford, Nottingham NG2 7QP

D&P/3.19/8224



Mansfield, Sutton-in-Ashfield and Kirkby-in-Ashfield

Local cycling guide

Cycling is a great way to keep fit, whilst avoiding the congestion on many roads. The aim of this guide is to show the cycle routes and facilities in Mansfield. Sutton-in-Ashfield and Kirkby-in-Ashfield.





Cycling in Mansfield

'Active' modes of travel have exploded in popularity.



Live longerHalve your risk of heart disease and cancerEarn that treatBurn 100 calories per mile you travel and
get fit for freeSave the planetDo your bit to improve the air we all breathe£500 p.a. fuel savingSave it now and spend it later





Want to find out more about cycling?

More information is available on the Travel Choice website www.nottinghamshire.gov.uk/travelchoice OR Nottinghamshire County Council website www.nottinghamshire.gov.uk/cycling

For information on the rights of way network and recreational cycling routes, please contact: **Countryside Access** Nottinghamshire County Council, County Hall, West Bridgford, Nottingham NG2 7QP. Tel: 0300 500 80 80 Email: countryside.access@nottsscc.gov.uk

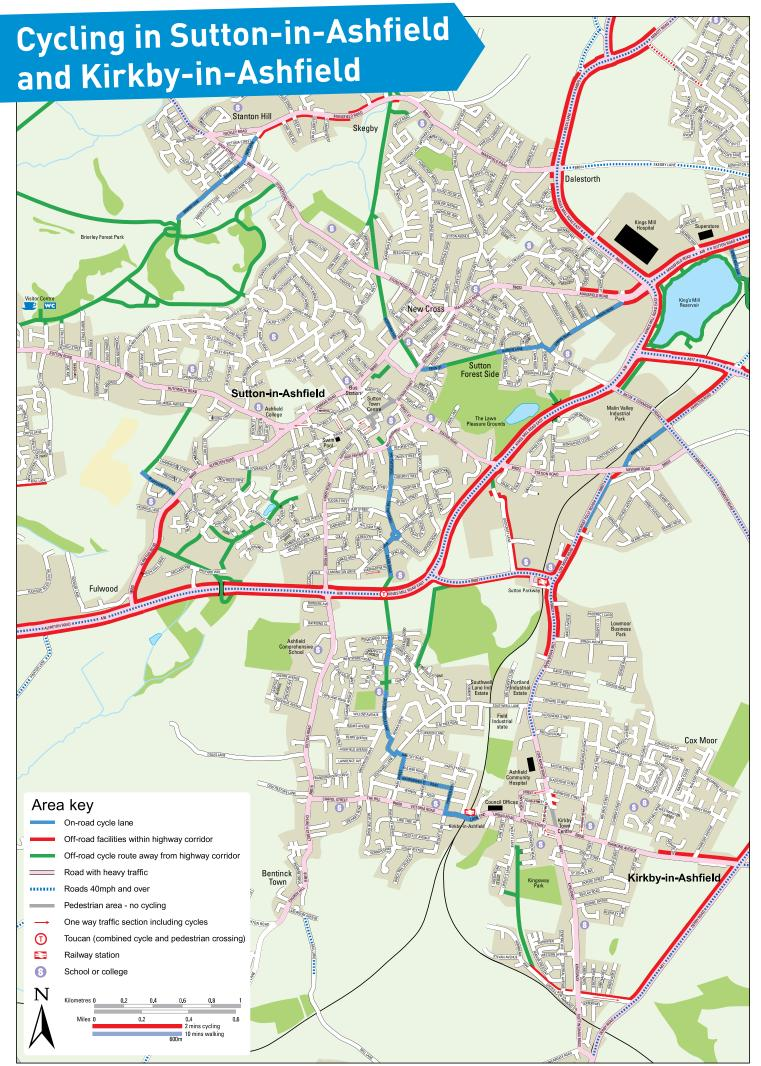
Reporting an issue

If you would like to report a public highway matter; including pavement and road defects, cycling issues and street light faults please contact **Nottinghamshire County Council** Tel: 0300 500 80 80 www.nottinghamshire.gov.uk/transport/roads

For routes off-highway routes (e.g. through parks) and street cleansing, please contact:

Ashfield District Council Tel: 01623 450 000 www.ashfield.gov.uk

Mansfield District Council Tel: 01623 463 463 www.mansfield.gov.uk



Maps reproduced from Ordnance Survey materials with the permission of Ordnance Survey on behalf of the Controller of Her Majesty's Stationery Office © Crown Copyright. Unauthorised reproduction infringes Crown Copyright and may lead to prosecution or civil proceedings. (Nottinghamshire County Council) (100019713) (2019).

Route 6 Cycle Services Mansfield

www.route6cycles.org

The BEST cycle service in Mansfield

Independent cycle & e-bike workshop

Bike & e-bike service from £25

Professional & fast

Open early 'til late

Free collection & return

£5 off any service! Exclusive to Berry Hill residents *

07969 009 657 E : info@route6cycles.org

8 Matlock Avenue Mansfield NG18 5DW



* See website for T&C ref: BH1 Offer valid until 31/10/20





REGISTER and PROTECT your bike for FREE at www.bikeregister.com



There are over 285,000 bikes stolen each year in the UK – don't let yours be one of them

Join the UK's police approved bicycle marking and FREE registration scheme

Why use BikeRegister?

- Reduces bike theft by up to 75%
- FREE lifetime membership access
- Used by every police force in the UK
- FREE BikeChecker service for second-hand bikes
- Over 835,000 bikes registered
- FREE stolen bike registration service
- Upgrade your security with a UV Covert Kit, Permanent Marking Kit or Membership Plus Kit

Register and secure your bike today at www.bikeregister.com



PUBLIC TRANSPORT



In this section:

- Travel Choice introduction to public transport
- Request your free Berry Hill Flyer tickets
- Berry Hill Flyer route map
- Stagecoach Mansfield bus route map

Train and Bus

The driving detox. Sit back, relax and find out why 5.4 billion journeys were made by bus and train in the UK last year.

- No more stress
- Sit back and enjoy the ride. Buy a season ticket for added discounts.

- Save money
- Reduce your carbon footprint
- Make everyone's journey quicker

Lower your CO₂ emissions.

A busy bus replaces 40 cars.

Get started

Plan your journey on the Travel Choice website **www.nottinghamshire.gov.uk/travelchoice** Download local maps and timetables from here too.



Berry Hill Flyer

Designed exclusively for Berry Hill residents, this handy guide will help you make the most of your dedicated bus service.



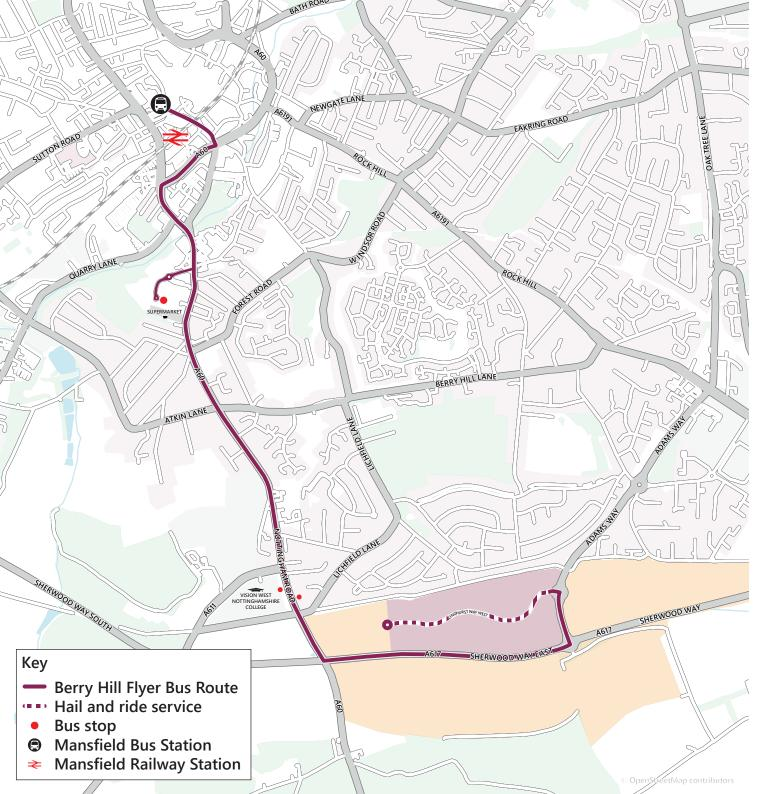
Try the Berry Hill Flyer for Free!

Request your free 3-month bus pass here:

https://www.smartsurvey.co.uk/s/BerryHillFlyer/

Terms and conditions

• Valid exclusively for the Berry Hill Flyer bus service. • Bus ticket not valid until date of first journey is recorded above. • Bus pass will be valid for three calendar months from date of first use, e.g., from 1st January until 1st April. • For the use of the individual named on this pass only. • This pass does not guarantee a seat on any service. • This pass may be confiscated if abused. No alternative or replacement pass will be offered. • Bus pass remains the property of The Lindhurst Group. Full terms and conditions available at: https://berry-hill.co.uk/transport/



Bus Timetable

Berry Hill - Mansfield Operating Monday to Saturday

				r '		r i			
Lindhurst Way West**	0605	0645	0705		0845		1725		
Derby Road College	0611*	0651*	0711*	Then every 20	0851*	Then every 40	1731*		
Nottingham Road, Sainsburys	0617*	0657*	0717*	mins until	0857*	mins until	1737*		
Mansfield Bus Station	0622	0702	0722		0902		1742		
*Drop off only **Hail and Ride									

Mansfield - Berry Hill Operating Monday to Saturday

Mansfield Bus Station	0845	Then every 40 mins until	1625	Then every 20 mins until	1805		
Nottingham Road, Sainsburys	0850*		1630*		1810*		
Derby Road College	0856*		1636*		1816*		
Lindhurst Way West**	0902		1642		1822		
*Pick up only_**Hail and Ride							

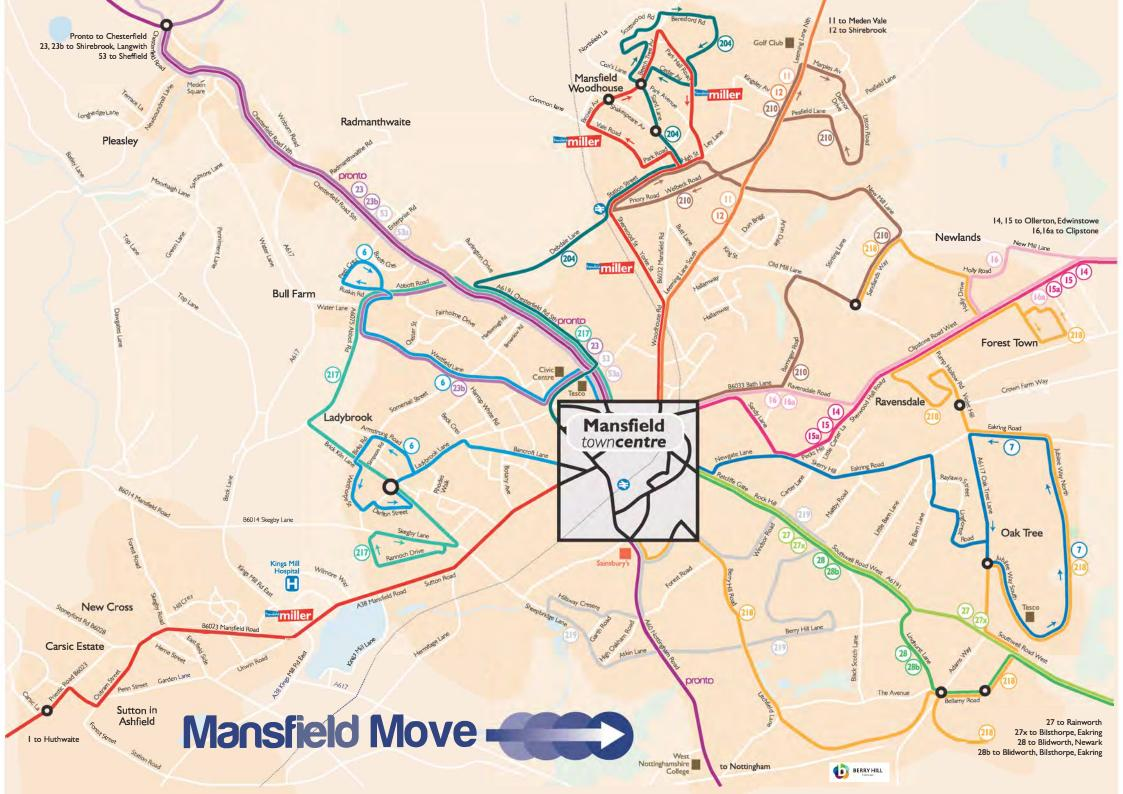
Hail and Ride


There are currently no fixed bus stops within the Berry Hill development, therefore the Berry Hill Flyer will operate as a hail-and-ride service along Lindhurst Way West only, until further notice. To catch the Berry Hill Flyer, please make your way to Lindhurst Way West and signal for the bus driver to stop as the bus approaches your location.

For more information



This service is operated by Nottinghamshire County Council. For more information please call 0115 969 4390 or visit www.nottinghamshire.gov.uk/nottsbusconnect. Alternatively you can call Traveline to speak with an advisor on 0871 200 22 33 or visit www.traveline.info





Car Share with Nottinghamshare

Car Sharing simply means travelling in a car with other people...it doesn't mean lending your car out!

Become a savvy sharer today!

What are the benefits?

- Cut your costs Reduce the cost of parking and split the fuel bill
- Improve air quality Share your journey to reduce the number of cars on the road
- It's flexible Only share when it's convenient for you
- Make new friends Or catch up with your existing ones







MANSFIELD



Who can share?

"Nottinghamshare" is a free online tool to help you find a car share buddy. Whether it's a regular journey or a one-off trip, Nottinghamshare will search to see if there is anyone who you could share with!

You don't need to own a car to become a car sharer - you can be either a passenger or a driver with "Nottinghamshare". It's fun, flexible and free to join!

Get started

Visit *www.nottinghamshare.com* today and find a driver or passenger to share your journey with by following these 3 easy steps:

- 1. Add your journey details and filter your preferences
- 2. Pick a travel companion from your list of matches
- 3. Confirm your journey and start sharing!

You can also calculate how much money you will save per year by car sharing!

You're not committing to anything by signing up, so join now!



The Lindhurst Group



