APPLICATION FOR A MODIFICATION ORDER Wildlife and Countryside Act 1981 Nottinghamshire Definitive Map and Statement

To Nottinghamshire County Council, County Hall, West Bridgford, Nottingham, NG2 7QP

Stephen Parkhouse of Sorrento, Squires Lane, Kings Clipstone, Mansfield, NG21 9BP (on behalf of Nottinghamshire Area Ramblers)

hereby apply for an order under Section 53(2) of the Wildlife and Countryside Act 1981 modifying the Nottinghamshire Definitive Map and Statement for the District of Newark & Sherwood by

Adding a bridleway situated in the parishes of Caunton and Winkburn running from Maplebeck Road, Caunton at SK729600 to the Hockerton to Caunton Road at SK724576 in the parish of Winkburn.

Adding a bridleway situated in the parishes of Caunton and Winkburn running from the above bridleway at SK728591 to Winkburn FP5 at SK715589.

Upgrading from a footpath to a bridleway the route known as Winkburn FP5 from SK715589 to the end of the Winkburn FP5 at SK711584.

And shown on the annexed maps (4)

The 'Submission' in support of the application, which will be sent as digital files, includes a full list of the documentation included.

Documents used in submission

1766 Winkburn Estate Map, Survey & Plans NA DD/CW/5a/2 map

1790 Winkburn Beesthorpe Legal Agreement NA DD.BB 119/6

1799 Caunton Enclosure Map NA EA 125/2

1799 Caunton Enclosure Award QS Enrolment No5 1798 to1802 NA C/QDI 5

1824 Ellis Map Nottinghamshire NA RB BL96f

1835 Sanderson Map 20 miles round Mansfield, locally survey and produced multi page map.

1820 Henry Stevens British Library Early OS 002OSD00000004U00251000

1840 OS Old Series Nottinghamshire

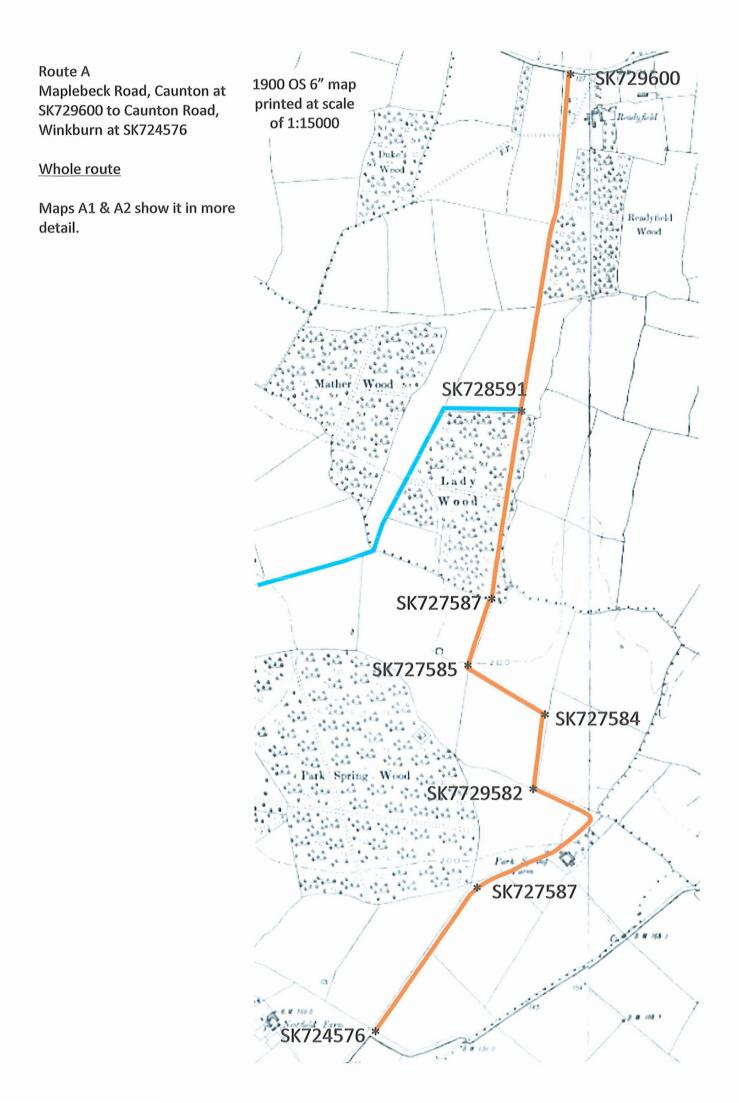
1884 OS Nottinghamshires XXIX.NE

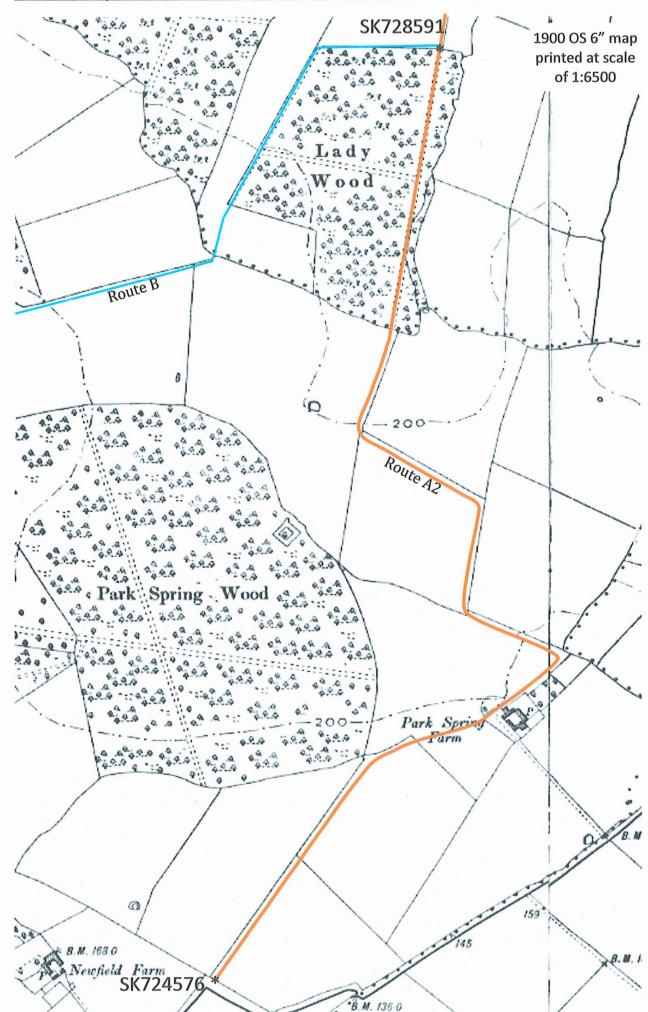
Meaby Nottinghamshire County Records of the 18th Century NA Ref Lib code 90

Nottinghamshire Archives Index of Quarter Sessions Highway cases up to 1974

1862 Caunton case – Dean Hall diversion NA C/QAH/30/31 – not relevant

1873 Caunton village diversion NA C/HA/30/48/1-7 - not relevant

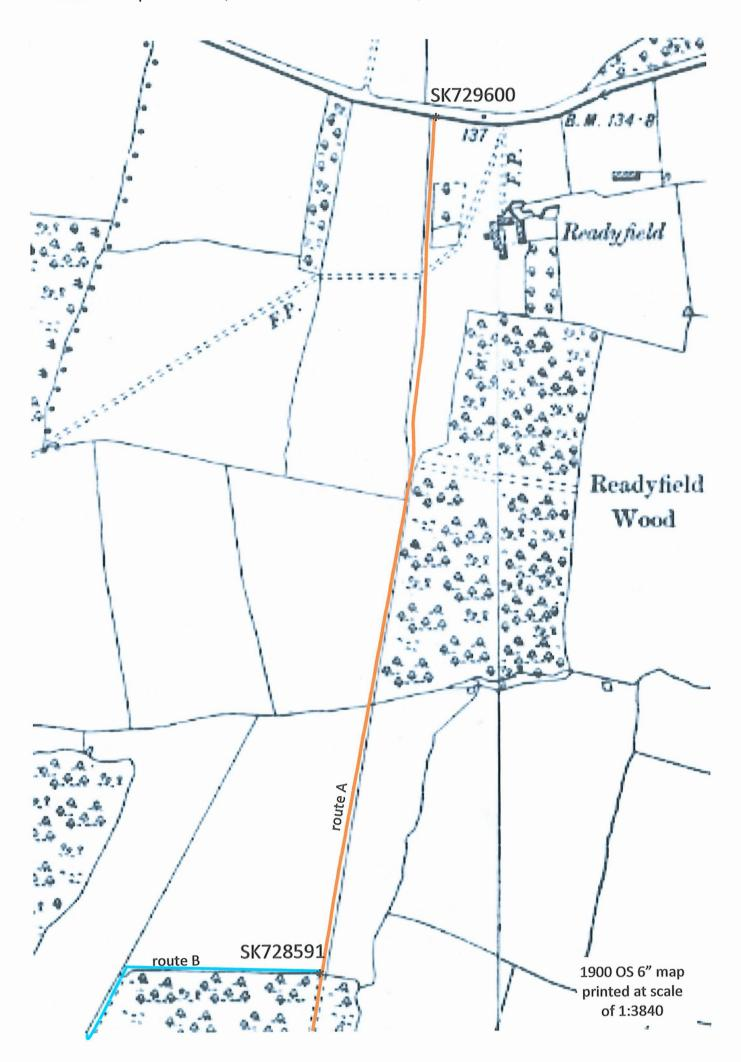


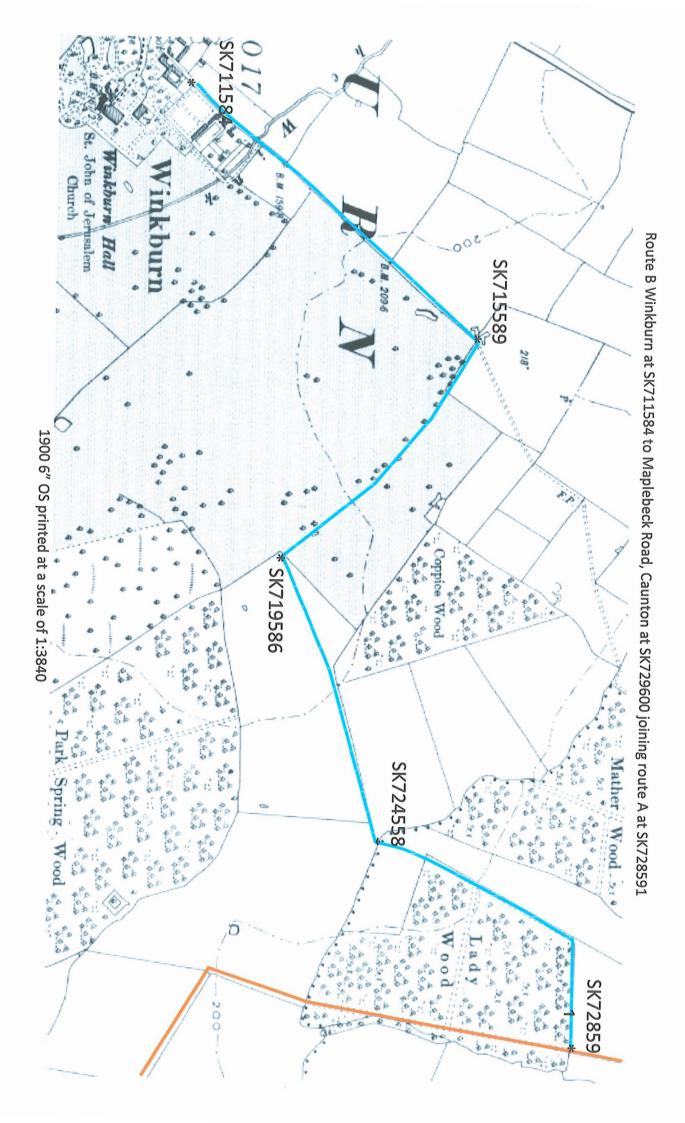


.....

11144

Route A2 Lady Wood at SK729600 to Caunton Road, Winkburn at SK72457





CERTIFICATE OF SERVICE OF NOTICE OF APPLICATION FOR A MODIFICATION ORDER Wildlife and Countryside Act 1981 Nottinghamshire Definitive Map and Statement

To Nottinghamshire County Council, County Hall, West Bridgford, Nottingham, NG2 7QP

I Stephen Parkhouse of Sorrento, Squires Lane, Kings Clipstone, Mansfield, NG21 9BP (on behalf of Nottinghamshire Area Ramblers)

hereby certify that the requirements of paragraph 2 of Schedule 14 of the Wildlife and Countryside Act 1981 have been complied with by serving a notice of application for a Definitive Map and Statement Modification Order on each of the Owners/Occupiers, listed below, affected by the routes situated in the parishes of Caunton and Winkburn running from Maplebeck Road, Caunton at SK729600 to the Hockerton to Caunton Road at SK724576 in the parish of Winkburn and from that route at SK728591 in the parish of Caunton to Winkburn at SK711584.

Notifications sent to:-

ADRIAN GEORGE BARBER DAVIE-THORNHILL of Estate Office, Stanton Hall, Stanton-in-Peak, Matlock, Derbyshire, DE4 2LW

MATTHEW ADRIAN ARNOLD and PAULA LOUISE ARNOLD of Newlands Farm, Caunton Road, Hockerton, Southwell, Notts NG25 0PN

Signed date 12th December 2019