APPLICATION FORM FOR DEPOSITS UNDER SECTION 31(6) OF THE HIGHWAYS ACT 1980

Part - Information Relating to the Applicant and Land to which the Application relates

1. To the Nottinghamshire County Council, County Hall, West Bridgford, Nottingham, NG2 7QP

2. Applicants Name & Address

The Trustees of G M T Foljambe's 1996 Discretionary Settlement Residuary Fund, c/o The Estate Office, Osberton, Worksop, Nottinghamshire, S81 OUG

3. Status of the Applicant

Peter Horne FRICS FAAV is making this application and the statement/declaration it contains on behalf of The Trustees of G M T Foljambe's Discretionary Settlement, who are the owners of the land described in paragraph 4 and in his capacity as owner's agent

4. Property to which Application relates

Land to North and South of Ollerton Road, Tuxford, Nottinghamshire, NG22 6PF

- 5. Ordnance Survey Grid Ref: SK716703
- 6. The deposit comprises the following statement and declarations:

Part B - Statement of the Highways Act

The Trustees of G M T Foljambe's 1996 Discretionary Settlement Residuary Fund are the owners of the land described in para 4 part A of this form and shown edged red on the map accompanying this statement

No ways over the land shown edged red on the accompanying map have been dedicated as Highways

STATEMENT OF TRUTH

WARNING: If you dishonestly enter information or make a statement that you know is, or might be, untrue or Misleading and if intend by doing so to make a gain for yourself or another person, you may commit the offence under Section 1 of the Fraud Act 2006, the maximum penalty for which is 10 years imprisonment or an unlimited fine, or both

I BELIEVE THAT THE FACTS AND MATTERS CONTAINED IN THIS FORM ARE TRUE

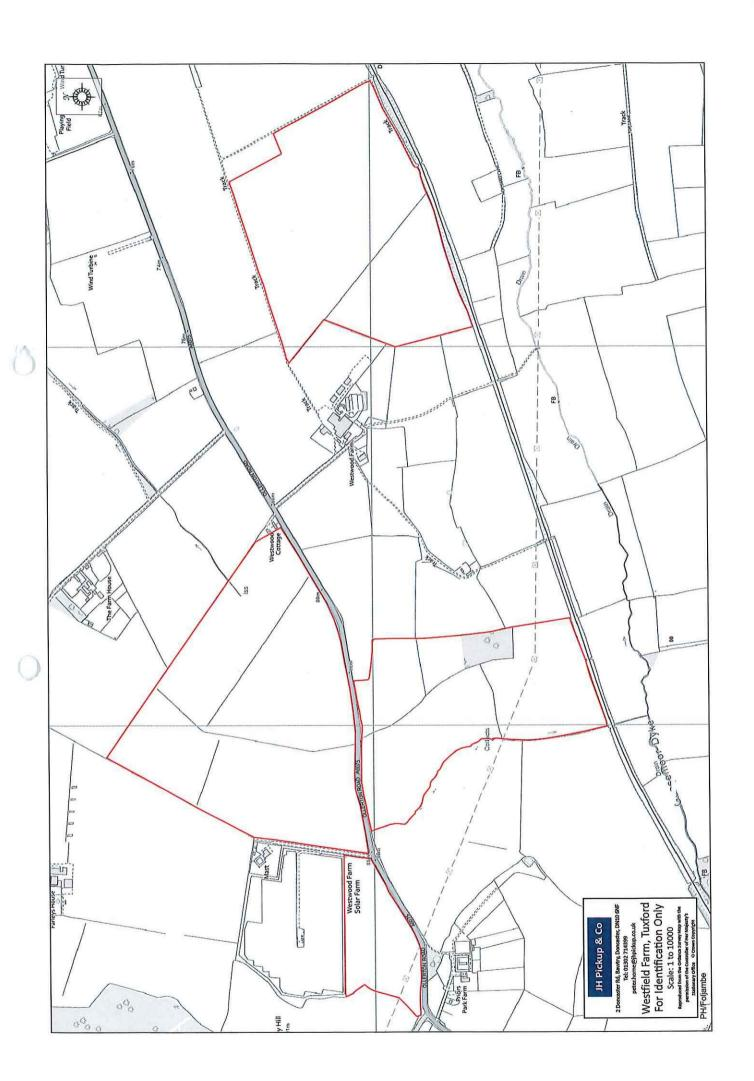
Signature

P Horne FRICS FAAV

As Agent to the Trustees of G M T Foljambe's 1996 Discretionary Settlement

Peter Horne FRICS FAAV

Date: 1,5-2019



DECLARATION UNDER SECTION 31 OF THE HIGHWAYS ACT 1980

- 1. The Trustees of G M T Foljambe's 1996 Discretionary Settlement Residuary Fund are the owners of the land described in the Statement dated day of May 2019 and shown edged red on the map accompanying this declaration
- No ways have been dedicated over the land edged red on the map accompanying this
 declaration and at the present time, the Trustees of G M T Foljambe's 1996
 Discretionary Settlement Residuary Fund have no intention of dedicating any public
 rights of way over their property

STATEMENT OF TRUTH

WARNING: If you dishonestly enter information or make a statement that you know is, or might be, untrue or Misleading and if intend by doing so to make a gain for yourself or another person, you may commit the offence under Section 1 of the Fraud Act 2006, the maximum penalty for which is 10 year imprisonment or an unlimited fine, or both

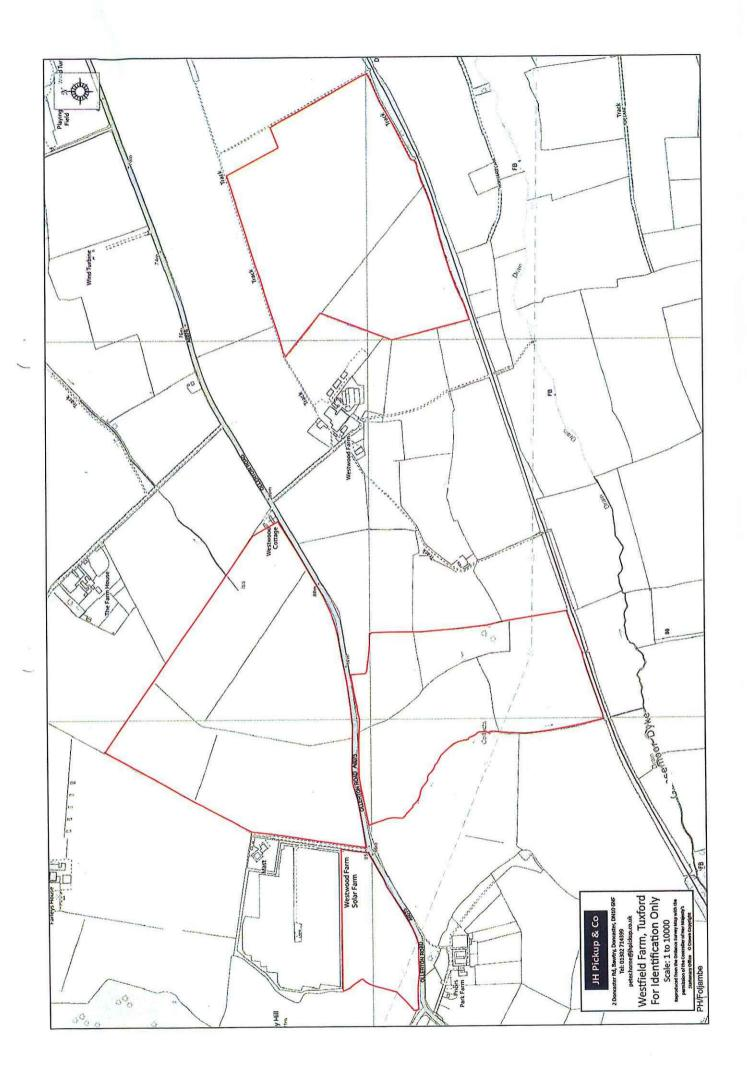
I BELIEVE THAT THE FACTS AND MATTERS CONTAINED IN THIS FORM ARE TRUE

Signature P Horne FRICS FAAV

As Agent to the Trustee of G M T Foljambe's 1996 Discretionary Settlement

Peter Horne FRICS FAAV

Date: 7-5(2019





FORM CA17: NOTICE OF LANDOWNER DEPOSITS UNDER SECTION 31(6) OF THE HIGHWAYS ACT 1980 AND SECTION 15A(1) OF THE COMMONS ACT 2006

Nottinghamshire County Council

An application to deposit a map and statement and lodge a declaration under section 31(6) of the Highways Act 1980 has been made in relation to the land (or lands) described below and shown edged in red on the accompanying map.

PLEASE NOTE:

This deposit may affect rights over the land described below. Deposits made under section 31(6) of the Highways Act 1980 may prevent deemed dedication of public rights of way over such land under section 31(1) of that Act. Deposits made under section 15A(1) of the Commons Act 2006 may affect the ability to register such land as a town or village green under section 15 of that Act. For further information, please see guidance at; www.gov.uk.

Description of the land(s):

Land to the North and South of Ollerton Road, Tuxford, Notts, NG22 6PF

Name of the Parish in which the land(s) is situated: Tuxford

The deposit was submitted by P Horne, on behalf of The Trustees of G M T Foljambe's 1996 Discretionary Settlement Residual Fund.

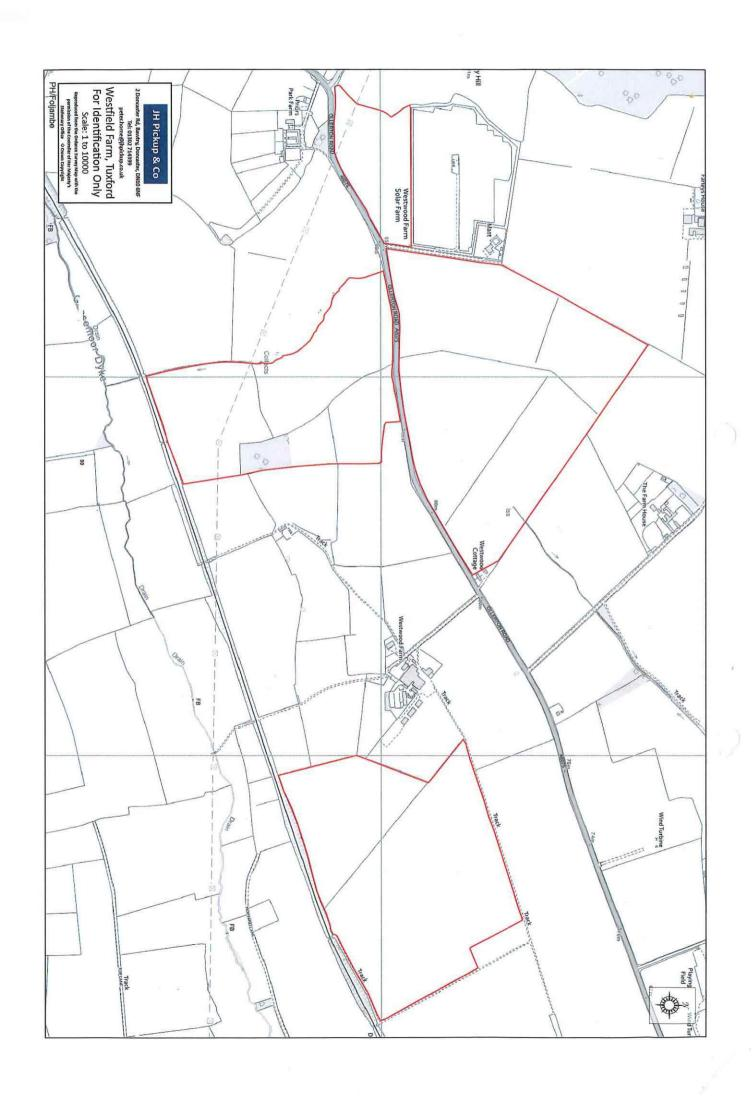
The authority maintains a register of maps, statements and declarations deposited under section 31A of the Highways Act 1980 and section 15B of the Commons Act 2006. This Landowner Declaration Register can be accessed online at: http://www.nottinghamshire.gov.uk or can be inspected free of charge by appointment at the Countryside Access Team, Nottinghamshire County Council, County Hall, West Bridgford, Nottingham. For further information please Contact Mary Mills Telephone 0115 977 5680 (Office opening hours: Mon. to Fri. 9:00am to 4:30pm).

Signed on behalf of Nottinghamshire County Council

Gary Wood: Group Manager, Highways and Transport

Date: 10th May 2019

Garn Wood.



THE ESTATE OFFICE OSBERTON WORKSOP NOTTINGHAMSHIRE S81 OUG

Tel: Worksop (01909) 472206 Fax: Worksop (01909) 530482

Your ref: PH/YH

1st May 2019

The Rights of Way Officer, Countryside Access Team, Nottinghamshire County Council, County Hall, West Bridgford, Nottingham, NG2 7QP.

For the attention of Mary Mills

Dear Sirs,

<u>Deposits Under Section 31(6) Of The Highways Acts 1980</u> The Trustees of G M T Foljambe's 1996 Discretionary Settlement Residuary Fund

Further to my recent helpful conversation with Mrs. Mills, I now enclose as requested two copies of the Statement and two copies of the Declaration made under the relevant divisions Section 31 of the Highways Act 1980 on behalf of my above clients in respect of their land at Ollerton Road, Tuxford.

I understand that the appropriate charge of £154 and if you would be so kind as to provide me with an invoice addressed to my Trustee clients I will arrange for immediate settlement.

I will appreciate confirming receipt of my clients Statement and Declaration.

Yours faithfully,

P. Horne, FRICS, FAAV.

Agent to the Trustee of G.M.T. Foljambe's 1996 Discretionary Settlement.