## **PLAN FOLIO**

## THE NOTTINGHAMSHIRE COUNTY COUNCIL (B684 TO A612 LINK ROAD) A6211 GEDLING ACCESS ROAD (SIDE ROADS) ORDER 2018

Route of new classified road

New highway

(Stipple hatching)

Highway to be improved, diverted, raised, lowered and otherwise altered (Cross hatching)

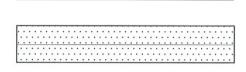
Highway to be stopped up (Zebra hatching)

Private means of access to be stopped up

(Solid black band)

New private means of access (Diagonal hatching)

New highway boundary











\_\_\_\_\_

## CONTENTS:

KEY PLAN, SITE PLAN (1-6)

These site plans show the routes of new highways, sites of improvement, stopping up and new accesses but not the widths or construction details.

KEY PLAN SCALE: 1:10,000 @A3 SITE PLAN: 1:2500 @A3

THE COMMON SEAL OF THE NOTTINGHAMSHIRE COUNTY COUNCIL

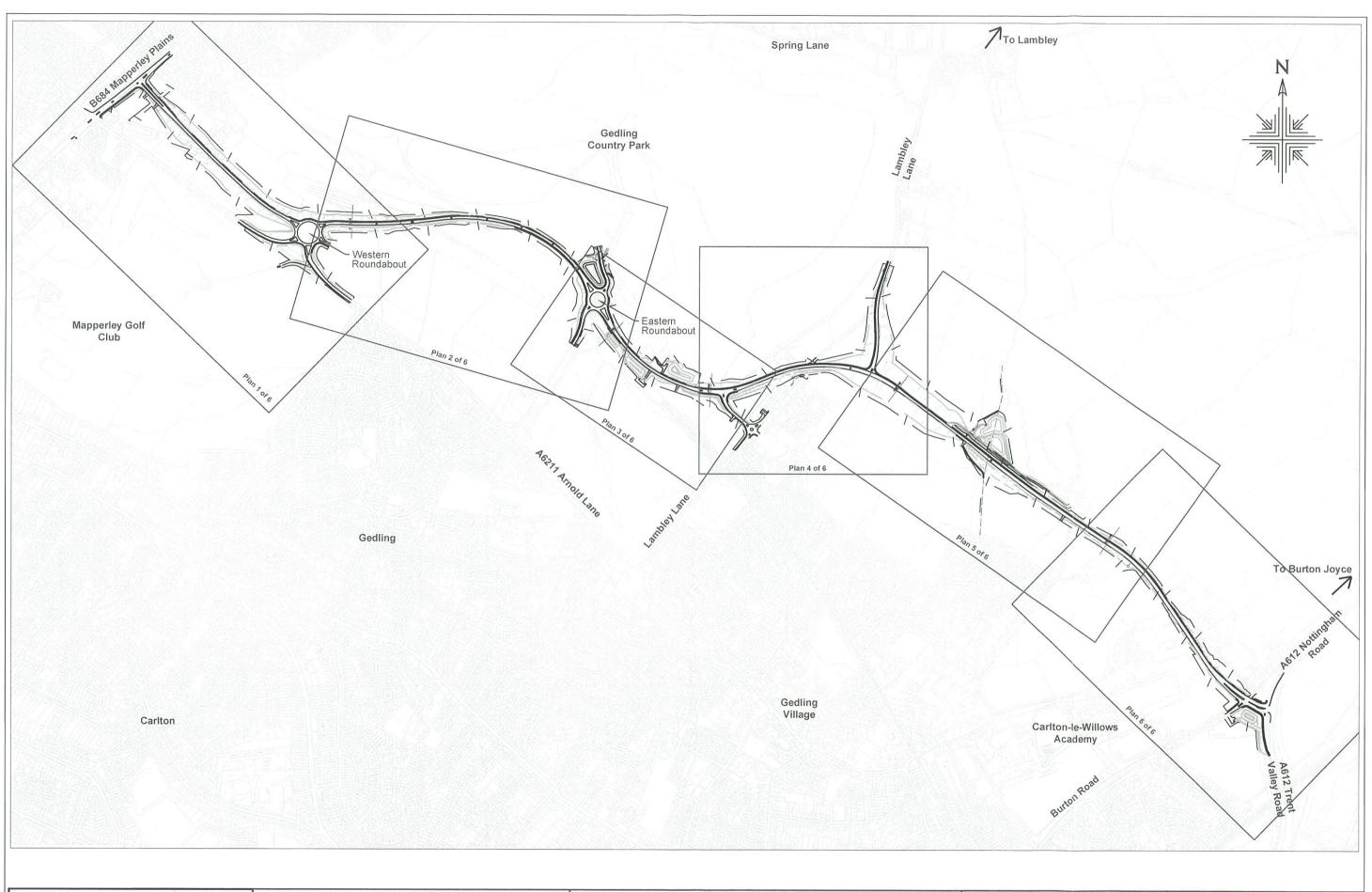
was hereunto affixed this 2 day of October 2018 in the presence of: -

SEAL REGISTER NO: 45095





©Nottinghamshire County Council

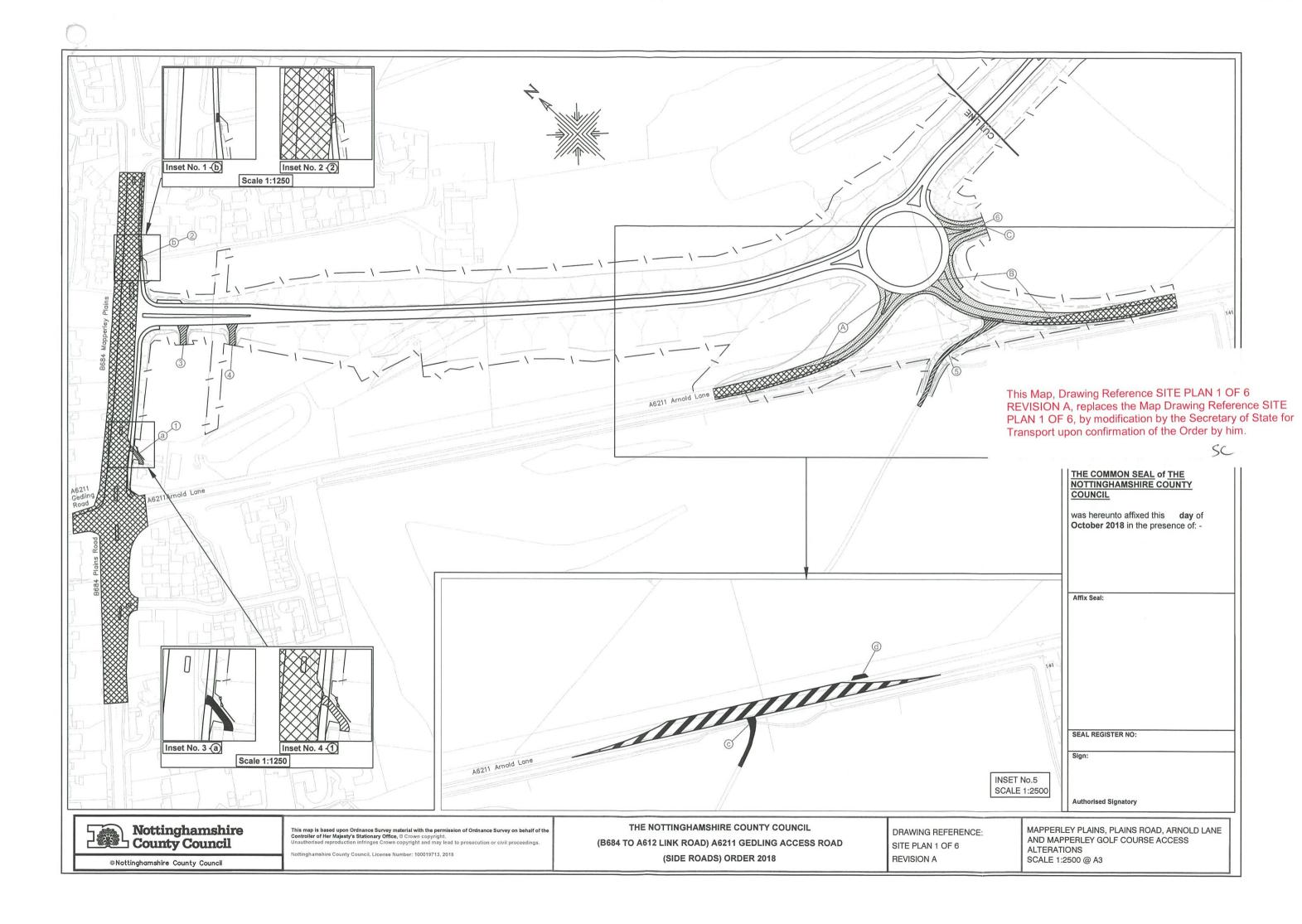


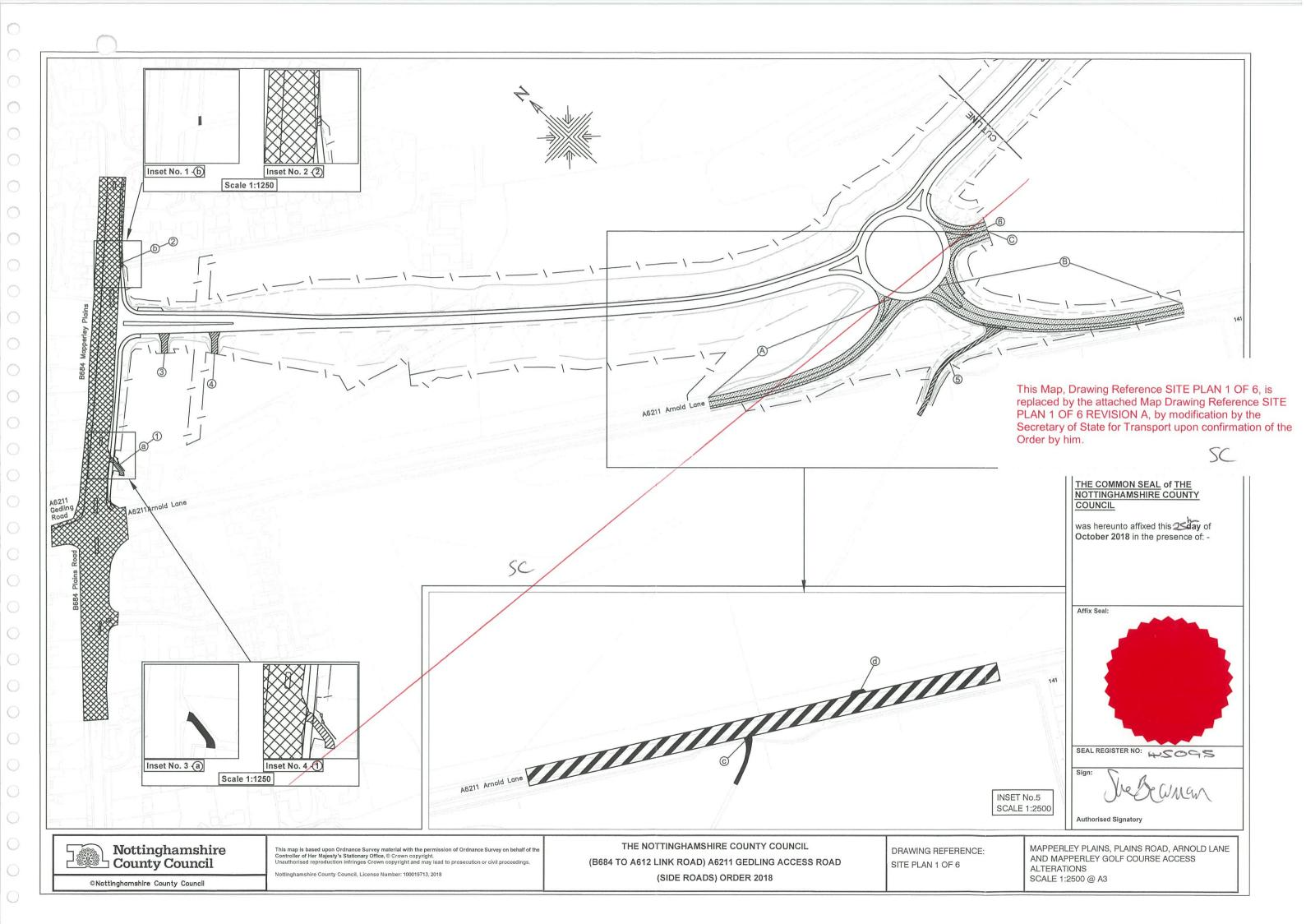
0

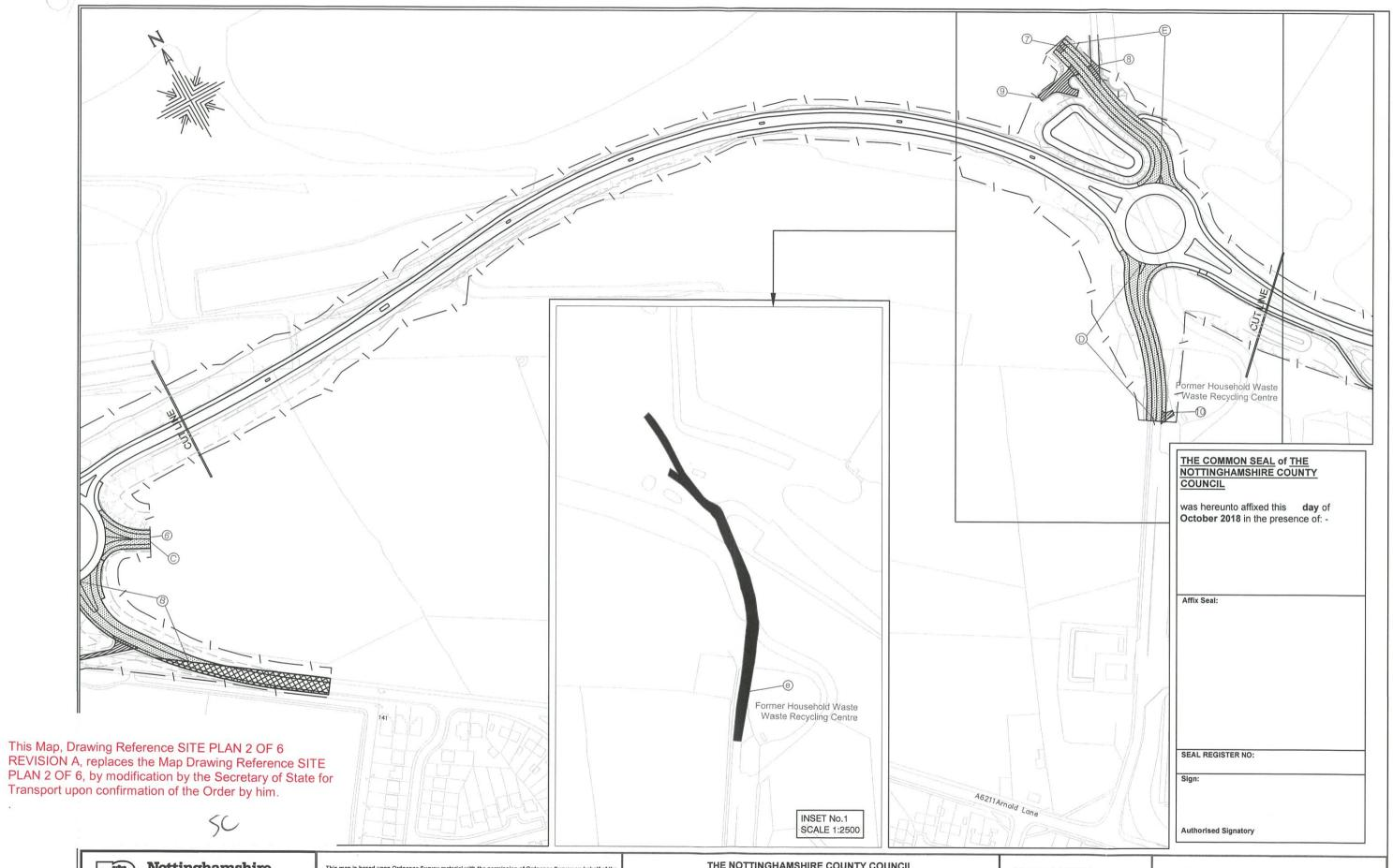
0

0

 $\bigcirc$ 







Nottinghamshire County Council

©Nottinghamshire County Council

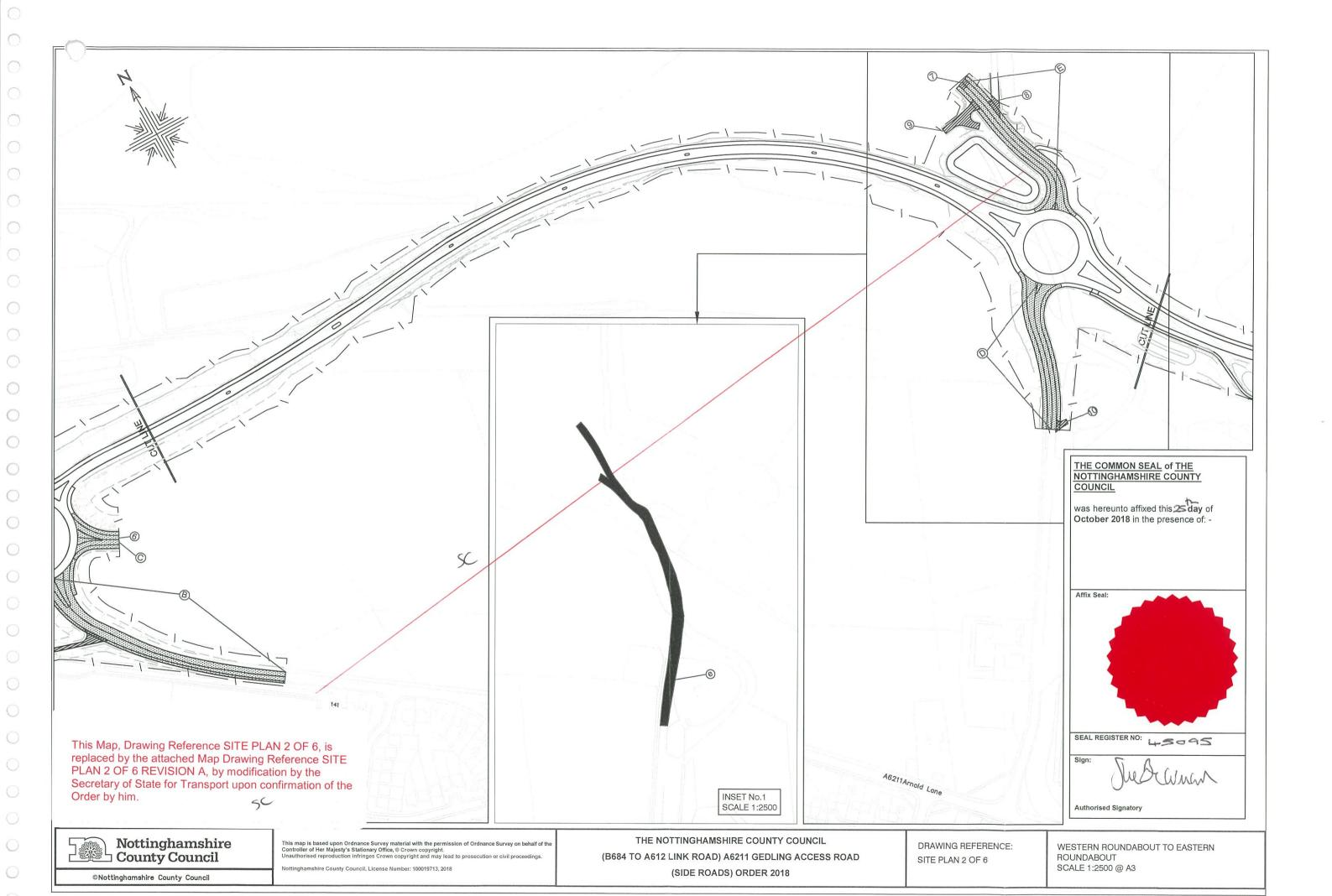
This map is based upon Ordnance Survey material with the permission of Ordnance Survey on behalf of the Controller of Her Majesty's Stationary Office, © Crown copyright.

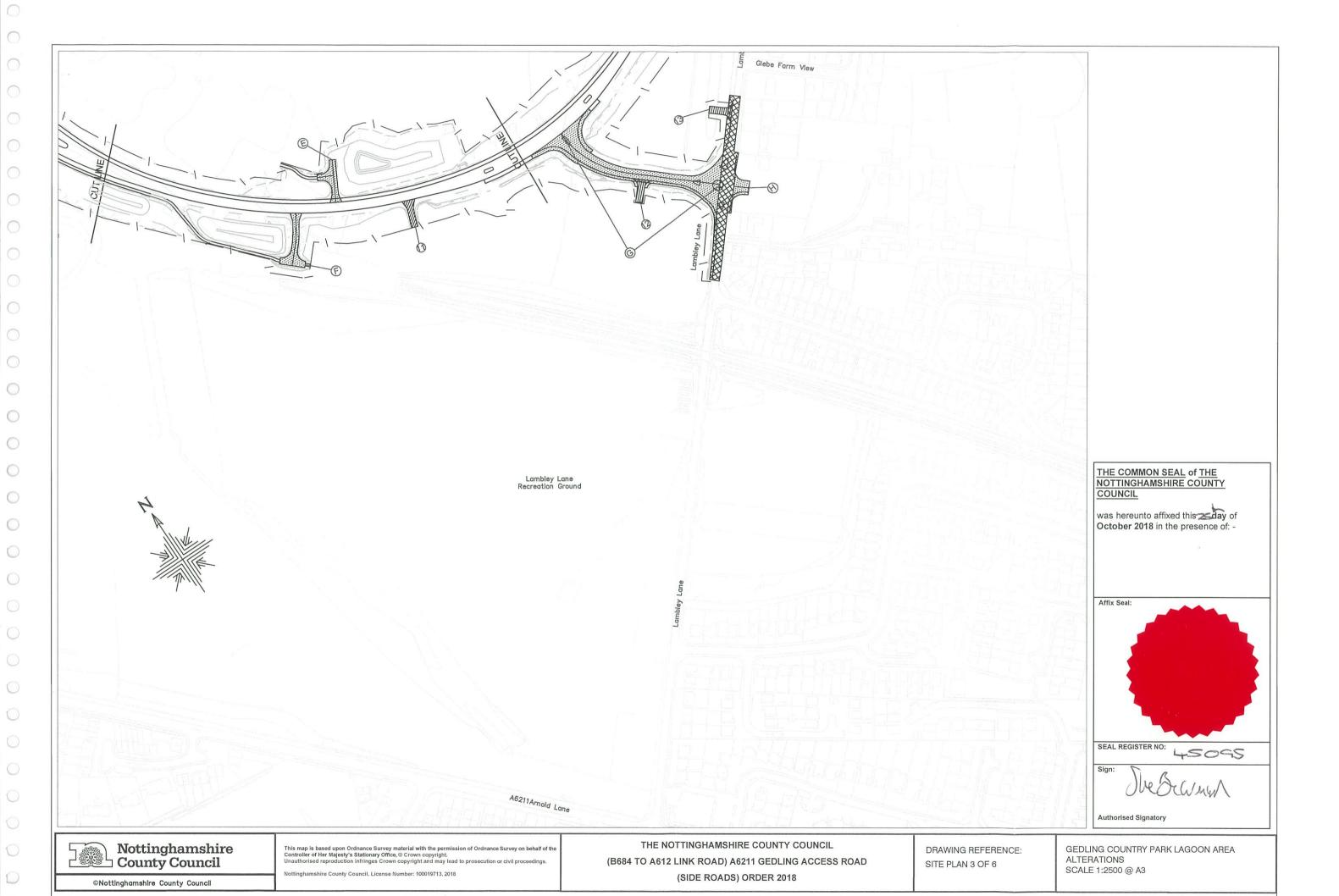
Unauthorised reproduction infringes Crown copyright and may lead to prosecution or civil proceedings.

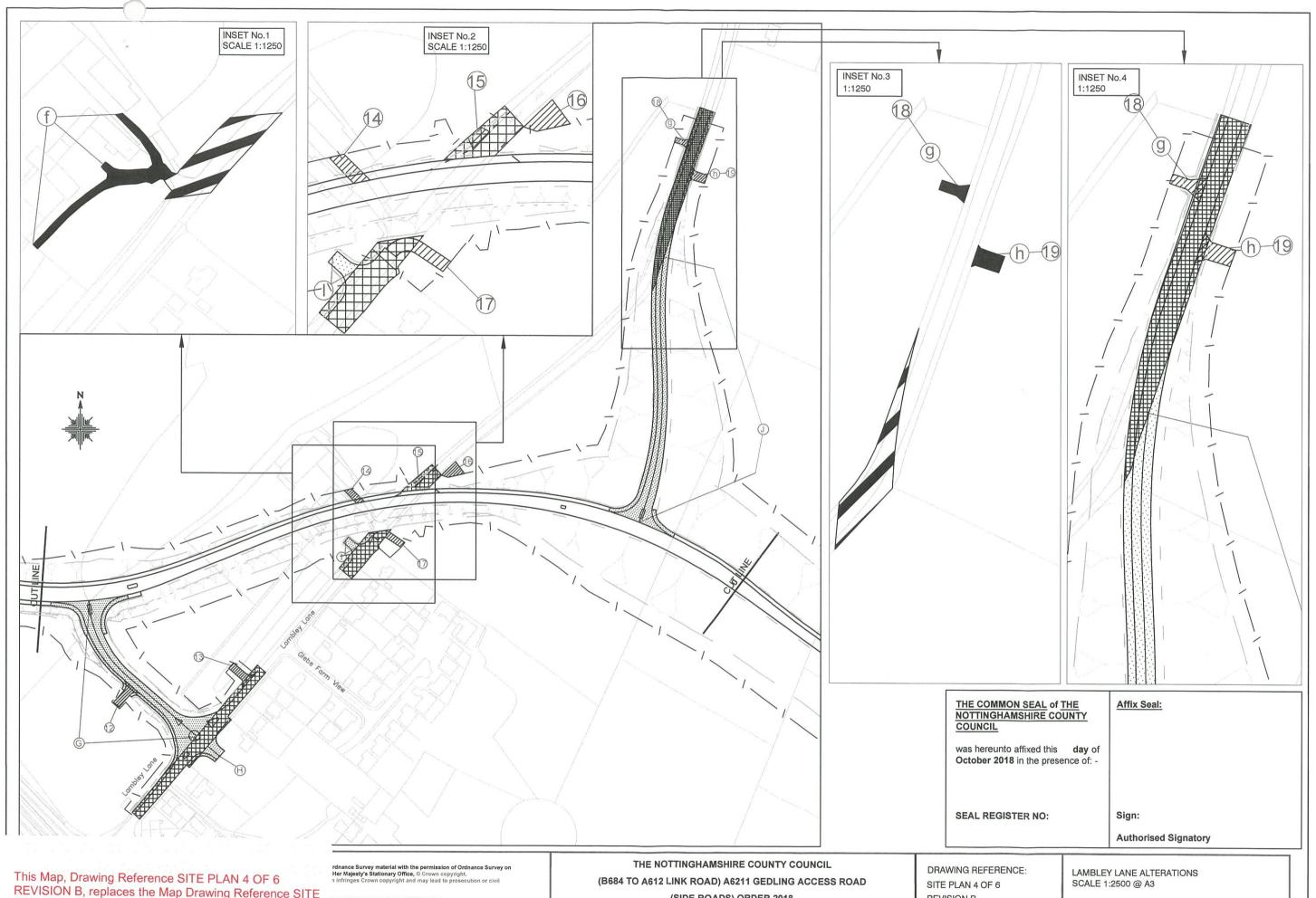
Nottinghamshire County Council, License Number: 100019713, 2018

THE NOTTINGHAMSHIRE COUNTY COUNCIL
(B684 TO A612 LINK ROAD) A6211 GEDLING ACCESS ROAD
(SIDE ROADS) ORDER 2018

DRAWING REFERENCE: SITE PLAN 2 OF 6 REVISION A WESTERN ROUNDABOUT TO EASTERN ROUNDABOUT SCALE 1:2500 @ A3



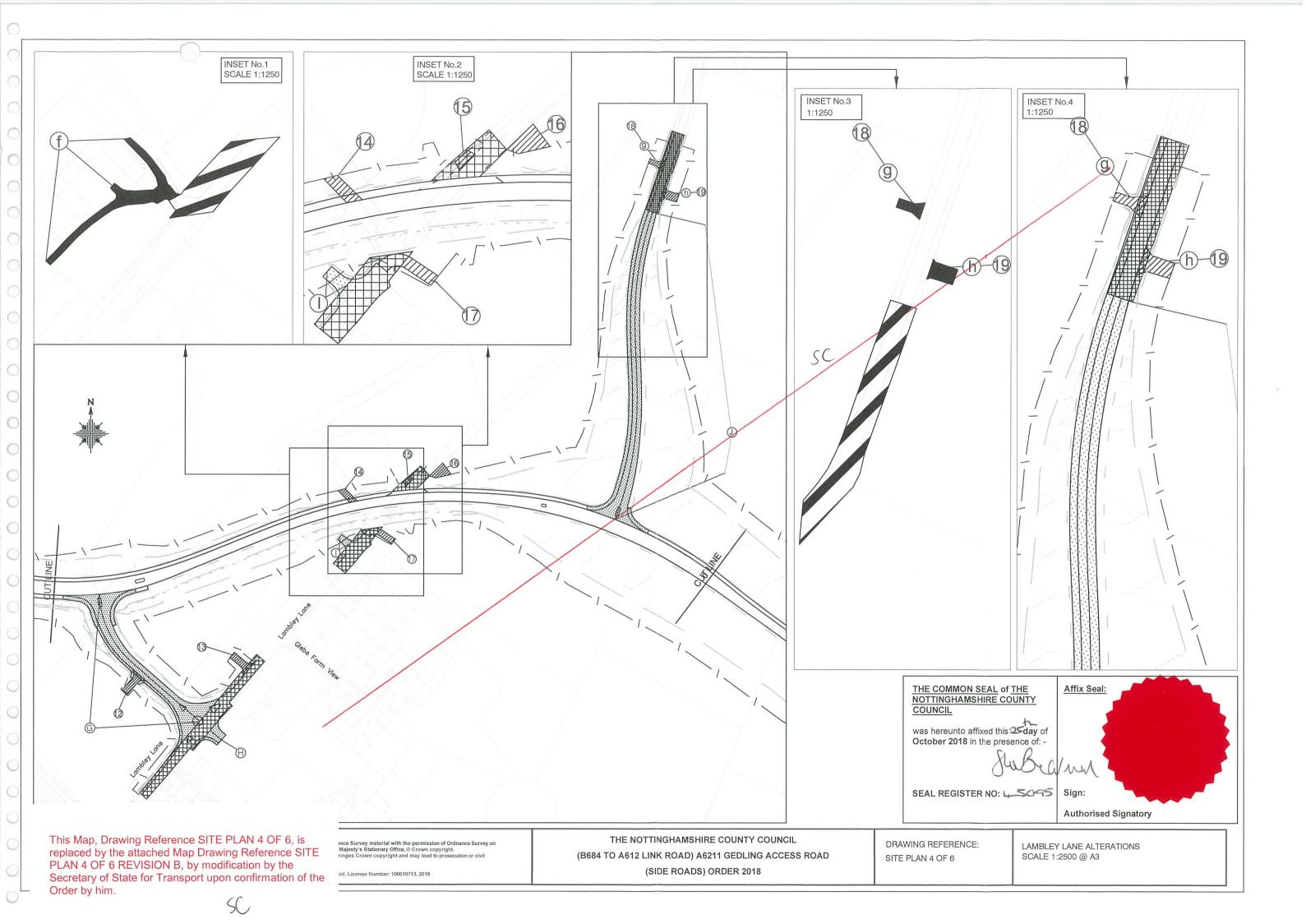


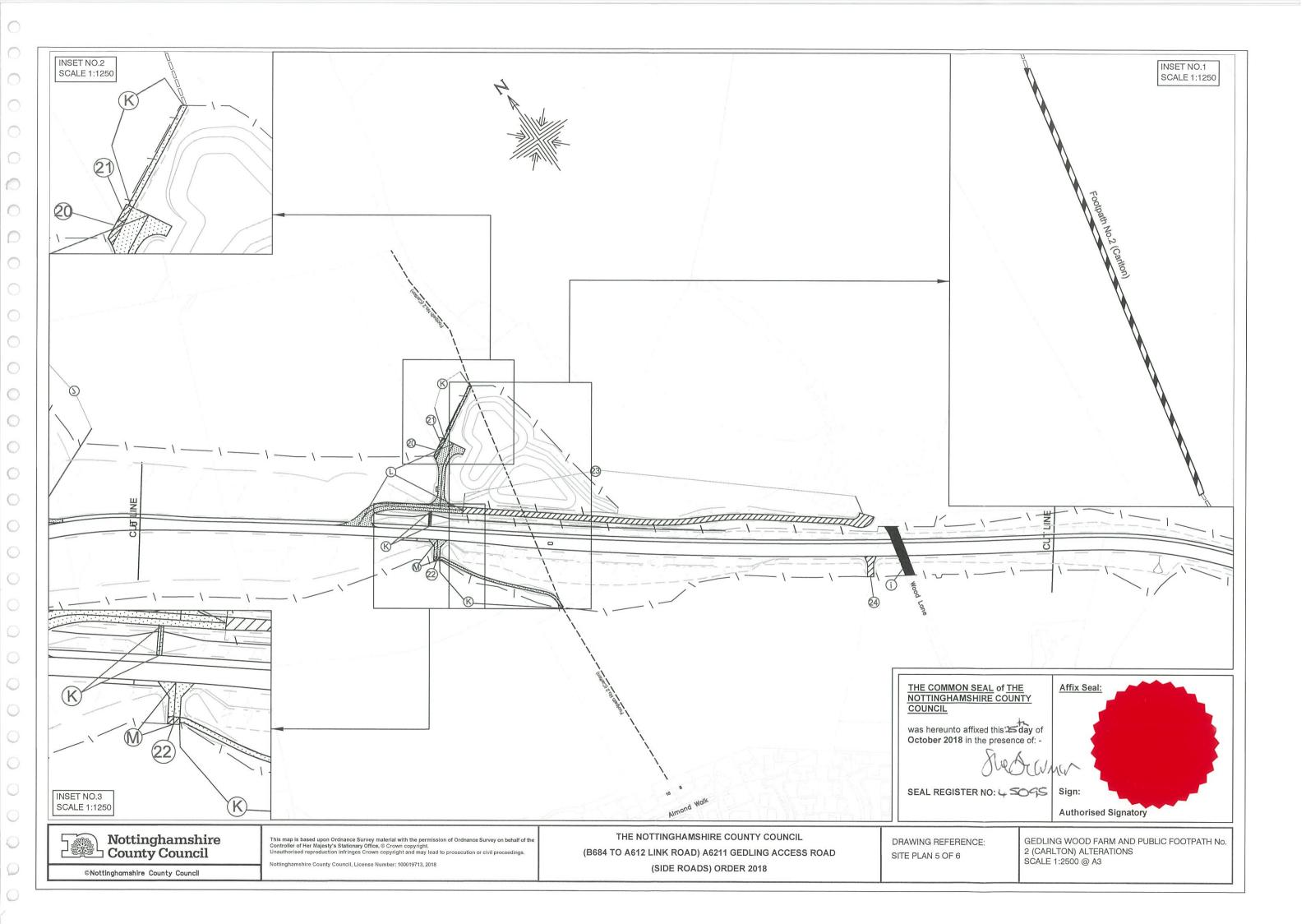


This Map, Drawing Reference SITE PLAN 4 OF 6 REVISION B, replaces the Map Drawing Reference SITE PLAN 4 OF 6, by modification by the Secretary of State for Transport upon confirmation of the Order by him.

(SIDE ROADS) ORDER 2018

**REVISION B** 







THE COMMON SEAL of THE NOTTINGHAMSHIRE COUNTY COUNCIL

was hereunto affixed this day of October 2018 in the presence of: -

Affix Seal:

SEAL REGISTER NO:

Authorised Signatory

This Map, Drawing Reference SITE PLAN 6 OF 6 REVISION B, replaces the Map Drawing Reference SITE PLAN 6 OF 6, by modification by the Secretary of State for Transport upon confirmation of the Order by him.





©Nottinghamshire County Council

This map is based upon Ordnance Survey material with the permission of Ordnance Survey on behalf of the Controller of Her Majesty's Stationary Office, © Crown copyright, Unauthorised reproduction infringes Crown copyright and may lead to prosecution or civil proceedings.

DRAWING REFERENCE: SITE PLAN 6 OF 6 **REVISION B** 

Whitworth Drive

WHITE GATES OFF WOOD LANE TO A612 SCALE 1:2500 @ A3

THE NOTTINGHAMSHIRE COUNTY COUNCIL (B684 TO A612 LINK ROAD) A6211 GEDLING ACCESS ROAD (SIDE ROADS) ORDER 2018

