

## **Employment Bulletin**

A Monthly Analysis of Employment, Unemployment and Jobs

EB 6/15

### May 2015

Unemployment according to the Government's preferred measure was 1.81 million in the three months to April 2015, down 43,000 from the previous three months and down 349,000 from the same period a year ago. The unemployment rate was 5.5%, down 0.2 from the previous three months and down 1.1 from a year earlier.

The unemployment rate for 18-24 year olds was 14.3% in the three months to April 2015, down by 0.1% on the guarter and down 2.0% on the year. There were 585,000 unemployed young people aged from 18 to 24 in the guarter to April 2015. This is down by 2,000 on the quarter and down by 90,000 over the year. Comparisons of youth unemployment over time are complicated by the fact that unemployment rates are calculated as the number of unemployed people divided by the economically active

**Key Facts** Claimant count in Nottinghamshire falls by 837 over the month. Jobless total now 16,187. Claimant count rates in May (residence based);

**United Kingdom 1.9%** East Midlands 1.7% Nottinghamshire 2.3% **County 1.7% City 3.7%** 

LFS Unemployment in the United Kingdom 1,810,000 or 5.5% of the workforce.

population which excludes those not seeking or available for work. Unemployment rates are not the proportion of the total population who are unemployed. They are the proportion of the economically active population (those in work plus those seeking and available to work) who are

unemployed. The long-term increase in the proportion of young people going into fulltime education reduces the size of the economically active population and therefore increases the unemployment rate.

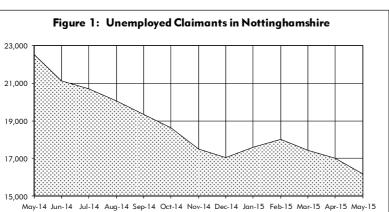
The seasonally adjusted claimant figure for the United Kingdom decreased by 6,505 last month to 791,793 and was down 290,928 over the year.

The number of people in employment aged 16 and over increased by 114,000 over the quarter to reach 31.05 million. The employment rate for those aged 16 to 64 is now 73.4%, up 0.1 from the previous guarter and up 0.7 from a year earlier.

The number of people in full-time employment increased

Figure 1: Unemployed Claimants in Nottinghamshire 23,000 21,000 19,000 17,000 15,000 May-14 Jun-14 Jul-14 Aug-14 Sep-14 Oct-14 Nov-14 Dec-14 Jan-15 Feb-15 Mar-15 Apr-15 May-15

> Please acknowledge the source when quoting from this bulletin This bulletin is also available via our website at: www.nottinghamshire.gov.uk/living/business/economicdata/employmentbulletins



by 103,000 on the quarter to reach 22.74 million. The number of people in part-time employment was 8.31 million in the three months to April 2015, up 10,000 on the previous quarter.

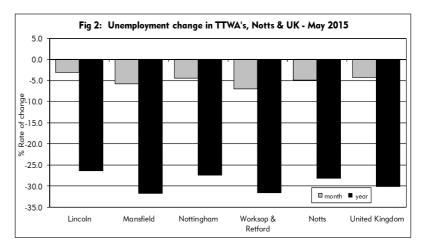
In the three months to April 2015, there were 9.02 million economically inactive people aged from 16 to 64, down 10,000 from the previous quarter but up 60,000 from a year earlier.

Average total pay (including bonuses) was £493 per week in April 2015. Over the year total pay for employees in Great Britain increased by 2.7%. Average regular pay (excluding bonuses) was £462 per week in April 2015. Over the year regular pay for employees in Great Britain rose by 2.7%. Between April 2014 and April 2015, the Consumer Prices Index fell by 0.1%

There were 734,000 job vacancies in the three months to May 2015, little changed from the three months to February 2015 and up 82,000 on a year earlier.

There were 2.5 unemployed people per vacancy in the period from February 2014 to April 2015, down 0.1 on the quarter and down by 0.9 on the year.

In the three months to April 2015, 110,000 people became redundant in the three



months prior to their Labour Force Survey interview. This is down 4,000 from the previous three months and down 10,000 on the year. The redundancy rate was 4.2 per 1,000 employees, down 0.2 from the previous three months and down 0.5 from a year earlier.

The unadjusted claimant figure for the United Kingdom has decreased by 34,005 over the month to 761,962. The proportion unemployed calculated on the residence base now stands at 1.9% of the population aged 16-64.

The number of claimants in Nottinghamshire decreased by 837 between April and May 2015. The total of 16,187 is 6,349 less than it was a year ago (see figure 1).

The proportion unemployed in Nottinghamshire is now 2.3%. This is higher than the East Midlands (1.7%) and the United Kingdom (1.9%).

Between April and May 2015, unemployment decreased in all of the four Travel To Work Areas in the County (figure 2). Worksop & Retford experienced the largest decrease with a rate of change of -7.0%, followed by Mansfield with -5.8% Nottingham with -4.5% and Lincoln with -3.1%. Compared with May 2014, all of the four TTWA's in the County have reduced numbers of claimants. The largest change has been in Mansfield with a rate of change of -31.8% followed by Worksop & Retford with -31.7%, Nottingham with -27.5% and

Unemployment decreased in all of the seven Local Authority Districts in the County over the month. The largest reductions were in Bassetlaw with -7.1%, Newark & Sherwood with -6.8% and Mansfield with -6.0%.

Lincoln with -26.4%.

Area	No.of Claimants			Chang	Change over Claimant Co			unt Rate	
	Male	Female	Total	Month	Year	Male	Female	Total	
UK seasonally adjusted	506,347	285,446	791,793	-6,505	-290,928	2.5	1.4	1.9	
United Kingdom	490,896	271,066	761,962	-34,005	-328,014	2.4	1.3	1.9	
East Midlands	32,054	17,768	49,822	-2,567	-22,730	2.2	1.2	1.7	
Notts County (a)	5,336	2,905	8,241	-443	-3,444	2.1	1.2	1.7	
Nottm City (b)	5,348	2,598	7,946	-394	-2,905	4.8	2.5	3.7	
Nottinghamshire (a+b)	10,684	5,503	16,187	-837	-6,349	3.0	1.5	2.3	

The rates shown in tables 1-4 are supplied by ONS. They are calculated by expressing the claimant count figures as a proportion of the resident population aged 16-64 derived from the latest mid-year population figures.

Unemployment in the City of Nottingham decreased by 394 over the month resulting in a rate of change of -4.7%.

The rates of change have varied throughout the County over the year, from -32.9% in Bassetlaw to -25.9% in Newark & Sherwood. Nottingham City changed by -26.8% over the year.

Un employment decreased in all of the eight Parliamentary Constituencies in the County during May. Newark, Bassetlaw and Mansfield recorded the largest decreases, experiencing rates of change of -7.7%, -7.2% and -6.0% respectively. Over the month Nottingham East has changed by -4.6%, Nottingham North by -5.5% and Nottingham South by -3.7%.

All of the eight Parliamentary Constituencies in the County have decreased numbers of claimants compared with the same period last year resulting in rates of change ranging from -23.3% in Newark to -33.1% in Bassetlaw. The three Nottingham Constituencies have rates of change of -27.3% in Nottingham East, -27.3% in Nottingham North and -25.1% in Nottingham South.

Table 2: Claimant Count by	<b>Travel To Work Areas</b>	in Nottinghamshire, Ma	ay 2015
----------------------------	-----------------------------	------------------------	---------

Travel To Work Area	No.of Claimants			Chang	Change over		Claimant Count Rate		
	Male	Female	Total	Month	Year	Male	Female	Total	
Lincoln	2,736	1,396	4,132	-132	-1,484	2.7	1.3	2.0	
Mansfield	2,337	1,355	3,692	-227	-1,724	2.6	1.5	2.0	
Nottingham	8,454	4,240	12,694	-603	-4,822	3.1	1.6	2.3	
Worksop & Retford	820	446	1,266	-96	-588	2.2	1.2	1.7	

Proportions for Travel To Work Areas are calculated using the mid-2010 resident 16-64 population.

District	No.of Claimants			Change over Claimant			ant Coun	it Count Rate	
	Male	Female	Total	Month	Year	Male	Female	Total	
Ashfield	1,034	636	1,670	-67	-724	2.7	1.6	2.2	
Bassetlaw	741	408	1,149	-88	-563	2.1	1.2	1.6	
Broxtowe	664	370	1,034	-10	-374	1.9	1.1	1.5	
Gedling	750	376	1,126	-71	-450	2.1	1.0	1.6	
Mansfield	1,045	529	1,574	-101	-694	3.1	1.6	2.3	
Newark & Sherwood	693	382	1,075	-79	-375	1.9	1.1	1.5	
Nottingham**	5,348	2,598	7,946	-394	-2,905	4.8	2.5	3.7	
Rushcliffe	409	204	613	-27	-264	1.2	0.6	0.9	

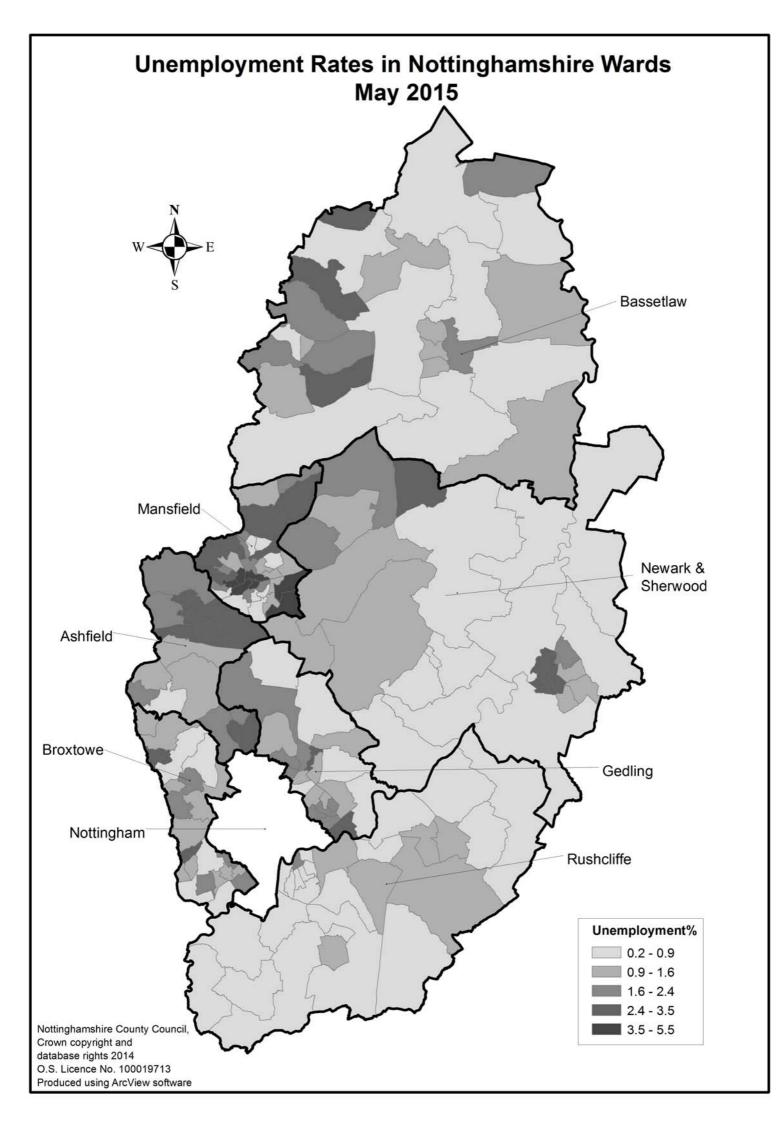
 Table 3: Claimant Count by Local Authority Districts in Nottinghamshire, May 2015

\*Figures relating to the Unitary Authority of Nottingham City in tables 3 & 4 are shown in italics.

<b>Table 4: Claimant Count by Parliamentar</b>	y Constituencies in Nottinghamshire, May 2015
--	---

Constituency	No.of Claimants			Change over Claimant Cour			ant Coun	t Rate
	Male	Female	Total	Month	Year	Male	Female	Total
Ashfield	843	528	1,371	-54	-571	2.6	1.6	2.1
Bassetlaw	714	389	1,103	-85	-545	2.2	1.2	1.7
Broxtowe	534	302	836	-7	-302	1.7	1.0	1.4
Gedling	683	317	1,000	-59	-378	2.4	1.1	1.7
Mansfield	1,045	529	1,574	-101	-694	3.1	1.6	2.3
Newark	501	275	776	-65	-236	1.6	0.9	1.3
Nottingham East	2,171	974	3,145	-152	-1,180	5.7	2.8	4.3
Nottingham North	1,870	1,046	2,916	-170	-1,094	6.5	3.3	4.8
Nottingham South	1,307	578	1,885	-72	-631	2.9	1.5	2.3
Rushcliffe	352	177	529	-28	-226	1.2	0.6	0.9
Sherwood	664	388	1,052	-44	-492	2.3	1.3	1.8

Proportions for Parliamentary Constituencies are calculated using the mid-2010 resident 16-64 age population.



#### WARD RATES RANKED IN DESCENDING ORDER

MansfieldPortland965.5MansfieldRansom Wood975.4MansfieldOak Tree985.2MansfieldNewgate954.7MansfieldNewgate964.2MansfieldWoodlands624.1MansfieldCarr Bank883.9BassettowWorksop South East1853.5MansfieldBroomhill673.2AshfieldBroomhill673.2AshfieldKirkby in Ashfield East1273.1Newark & SherwoodCastle963.1Newark & SherwoodMagnus1022.9MansfieldMeden473.0MansfieldPachields532.9AshfieldHucknall East1622.8GedlingNetherfield and Colvick1482.8GedlingNetherfield and Colvick1482.8MansfieldBull Form and Pleasley Hill612.8MansfieldMarket Warsop562.8GedlingKithky in Ashfield Central1162.6MansfieldMarket Warsop562.8GedlingKithky in Ashfield West1162.6AshfieldKuchnall Central1212.6AshfieldNetherfield1052.4GedlingDaybrook762.3MansfieldNetherfield1332.7Newark & SherwoodBoughton352.3 <td< th=""><th>DISTRICT</th><th>WARD</th><th>NUMBER</th><th>EST. %</th></td<>	DISTRICT	WARD	NUMBER	EST. %
MansfieldRanson Wood975.4MansfieldOak Tree985.2MansfieldLadybrook964.2MansfieldLadybrook624.1MansfieldCarr Bank883.9BassetlowWorksop South East1853.5MansfieldBroomhill673.3MansfieldWoodhouse703.2AnsnfieldKirkby in Ashfield East1273.1Newark & SherwoodCastle963.1MansfieldMansfield East322.9AshfieldSuthon in Ashfield East332.8AchfieldSuthon in Ashfield East2332.8AshfieldSuthon in Ashfield East2332.8AshfieldHucknall East1622.8GedlingKillisick1482.8Newark & SherwoodDevon1002.8MansfieldMarket Warsop562.8GedlingKillisick452.8GedlingKillisick1552.7BassetlowHarwarth1312.7BassetlowHarwarth1312.7BassetlowHarwarth1312.7BassetlowHarwarth1312.7BassetlowHarwarth1312.7BassetlowHarwarth1312.7BassetlowHarwarth1312.7BassetlowHarwarth1312.7BassetlowHarwarth131 </td <td></td> <td></td> <td></td> <td></td>				
MansfieldOak Tree985.2MansfieldNewgate954.7MansfieldLadybrook964.2MansfieldWoodlands624.1MansfieldWoodlands624.1MansfieldBassetlawWorksop South East1853.5MansfieldBroomhill673.2MansfieldWoodhouse703.2AshfieldKirkby in Ashfield East1273.1Newark & SherwoodCastle963.1Newark & SherwoodCastle513.0MansfieldPenniment513.0MansfieldPenfields532.9AshfieldPenfields532.9AshfieldSutton in Ashfiel East1622.8GedlingNetherfield and Colwick1482.8GedlingNetherfield and Colwick1482.8MansfieldBull Form ond Pleasley Hill612.8MansfieldMarket Warsap562.8GedlingKillisick452.8BroxtoweEastwood South1552.7Newark & SherwoodBoughton842.7AshfieldHucknall Central1162.6BassetlawHarworth1312.7Newark & SherwoodBoughton842.3GedlingBoington1052.4GedlingBoington1622.8BroxtoweStapleford North702.5 <td></td> <td></td> <td></td> <td></td>				
MansfieldNewgate954.7MansfieldLadybrook964.2MansfieldCarr Bank883.9BassettowWorksop South East1853.5MansfieldBroomhill673.3MansfieldWoodhouse703.2AnsnfieldKirkby in Ashfield East1273.1Newark & SherwoodCastle963.1MansfieldPenniment513.0MansfieldMeden473.0Newark & SherwoodMagnus1022.9AshfieldSutton in Ashfield East2332.8AshfieldBuil Form and Pleastey Hill612.8GeedlingNetherfield and Colvick1482.8Newark & SherwoodDevon1002.8MansfieldBuil Form and Pleastey Hill612.8GeedlingKillisick452.8Rovark & SherwoodBoughton1312.7Newark & SherwoodBoughton1312.7AshfieldKurkby in Ashfield West1162.6GassetlowLangold Harden Colvick762.3MansfieldNetherfield1792.5BrostoweStapleford North762.3MansfieldNetherfield1052.4GedlingDoybrook762.3MansfieldNetherfield422.6AshfieldNetherfield422.6AshfieldNetherfield42 <td></td> <td></td> <td></td> <td></td>				
MansfieldLadybrook964.2MansfieldCarr Bank883.9BassetlowWorksop South East1853.5MansfieldBroomhill673.3MansfieldWoodhouse703.2AshfieldKirkby in Ashfield East1273.1Newark & SherwoodCastle963.1MansfieldPenniment5.13.0MansfieldMeden473.0Newark & SherwoodMagnus1022.9MansfieldPeafields5.32.9MansfieldPeafields5.32.9MansfieldPeafield and Colwick1482.8GedlingNetherfield and Colwick1622.8GedlingNetherfield and Peaspely Hill612.8MansfieldBull Farm and Pleasley Hill612.8MansfieldBull Farm and Pleasley Hill612.8MansfieldBull Farm and Pleasley Hill1212.6GedlingKillisick452.8BroxtoweEastwood South1512.7Newark & SherwoodBoughton842.7AshfieldHucknall Central1212.6GedlingKirkby in Ashfield Central1212.6BassettowHarowrth1312.7Newark & SherwoodBoughton842.7AshfieldHucknall Central1212.6GedlingBoughton762.3Mansfield				
MansfieldWoodlands624.1MansfieldCarr Bank883.9BassettowWorksop South East1853.5MansfieldBroomhill673.2AshfieldKirkby in Ashfield East1273.1Newark & SherwoodCastle963.1MansfieldMeden473.0MansfieldMeden473.0MansfieldMeden473.0Newark & SherwoodMagnus1022.9AshfieldSutton in Ashfield East2.332.8AshfieldSutton in Ashfield East2.332.8AshfieldHucknall East1622.8GealingNetherfield and Colwick1482.8Newark & SherwoodDevon1002.8MansfieldBull Farm and Pleasley Hill612.8GealingKillisick452.8GealingKillisick452.8GealingKillisick452.8GealingKillisick452.8GealingKillisick452.8GealingKillisick452.8GealingKilkipin Ashfield Central1212.6AshfieldKirkby in Ashfield Central1792.5BrostoweStapieford North702.5BrostoweStapieford North762.3MansfieldNetherfield402.3GealingDoybrook762.2Ma		-		
MansfieldCarr Bank883.9BassetlawWorksop South East1853.5MansfieldBroomhill673.3MansfieldWoodhouse703.2AshfieldKirkby in Ashfield East1273.1MansfieldPenniment513.0MansfieldMeden473.0Newark & SherwoodMagnus1022.9MansfieldPeofields532.9MansfieldPeofields332.8AshfieldSutton in Ashfield East1622.8GedlingNettherield and Colwick1482.8Rewark & SherwoodDevon1002.8MansfieldBull Farm and Pleasley Hill612.8MansfieldBull Farm and Pleasley Hill612.8MansfieldBull Farm and Pleasley Hill132.7BassetlawHarworth1312.7Newark & SherwoodBoughton842.7AshfieldKirkby in Ashfield West1162.6BassetlawLangold422.6AshfieldKirkby in Ashfield Central1792.5GedlingBonington1052.4GedlingDaybook762.3BassetlawLangold422.6AshfieldSutton in Ashfield Central1792.5GedlingBonington1052.4GedlingDaybook762.3BassetlawMisterton33 <td></td> <td></td> <td></td> <td></td>				
BassetlawWorksop South East1853.5MansfieldBroomhill673.3MansfieldKirkby in Ashfield East1273.1Newark & SherwoodCastle963.1MansfieldPenniment513.0MansfieldMeden473.0Newark & SherwoodMeden473.0Newark & SherwoodMeden473.0AshfieldPeafields532.9AshfieldSutton in Ashfield East1622.8GedlingNetherfield and Colwick1482.8NamsfieldBul Farm and Pleasley Hill612.8MansfieldMarket Warsop562.8GedlingKillisick452.8BroxtoweEastwood South1552.7BassetlawHarworth1312.7AshfieldHucknall Central1212.6AshfieldKirkby in Ashfield Central1212.6AshfieldKirkby in Ashfield Central1792.5BroxtoweStapleford North702.5BroxtoweStapleford North332.3BassetlawLangold442.2AshfieldNetterfield402.3GedlingDavbrook762.3BassetlawMisterton332.3BassetlawMisterton352.3BassetlawMisterton352.3BassetlawMisterton442.2<				
MansfieldBroomhill673.3MansfieldWoodhouse703.2AshfieldKirkby in Ashfield East1273.1Newark & SherwoodCastle963.1MansfieldPenniment513.0MansfieldMeden473.0Newark & SherwoodMagnus1022.9MansfieldPeafields532.9AshfieldSutton in Ashfield East2332.8GedlingNetherfield and Colwick1482.8Newark & SherwoodDevon1002.8MansfieldBull Farm and Pleasley Hill612.8MansfieldBull Farm and Pleasley Hill612.8GedlingKillisick452.8BroxtoweEastwood South1552.7BassetlawHarworth1312.7Newark & SherwoodBoughton842.7AshfieldHucknall Central1162.6AshfieldSutton in Ashfield Vest1162.6GassetlawLangold422.6AshfieldSutton in Ashfield Vest1052.4GedlingDonjoton762.3MansfieldNetherfield402.3BroxtoweStapleford North702.5GedlingDonjoton352.3BassetlawMisterton332.3BassetlawMisterton332.3BassetlawBoldynot762.2<				
MansfieldWoodhouse703.2AshfieldKirkby in Ashfield East1273.1Newark & SherwoodCastle963.1MansfieldPenniment513.0MansfieldMeden473.0Newark & SherwoodMagnus1022.9MansfieldPeafields532.9AshfieldSutton in Ashfield East2332.8AshfieldHucknall East1622.8GedlingNetherfield and Colwick1482.8Newark & SherwoodDevon1002.8MansfieldBull Farm and Pleasley Hill612.8MansfieldMarket Warsop562.8GedlingKillisick452.8BroxtoweEastwood South1552.7BassetlawHarworth1312.7Newark & SherwoodBoughton842.7AshfieldKirkby in Ashfield Central1212.6AshfieldKirkby in Ashfield Central1792.5BroxtoweStapleford North702.5GedlingDaybrook762.3GedlingDaybrook762.3MansfieldNewstead352.3BassettawMisterton332.3MansfieldNewstead352.1MansfieldNewstead852.1MansfieldMarket Warsop422.0MansfieldNewstead352.3Bas				
AshfieldKirkby in Ashfield East1273.1Newark & SherwoodCastle963.1MansfieldMeden473.0Newark & SherwoodMagnus1022.9MansfieldMeden473.0Newark & SherwoodMagnus1022.9AshfieldPedfields532.9AshfieldHucknall East2332.8AshfieldHucknall East2332.8AshfieldHucknall East1622.8GedlingNetherfield and Colvick1482.8Newark & SherwoodDevon1002.8MansfieldBull Farm and Pleasley Hill612.8MansfieldBull Farm and Pleasley Hill52.7BassettowHarworth1312.7Newark & SherwoodBoughton842.7AshfieldKillisick452.8BroxtoweBaughton842.7AshfieldKirkby in Ashfield Ewst1162.6AshfieldKirkby in Ashfield West1162.6AshfieldSutton in Ashfield Central1792.5GedlingBonjarton1052.4GedlingBonjarton1052.4GedlingNetherfield402.3Newark & SherwoodBridge762.2MansfieldNetherfield North1332.1MansfieldNetherfield North1432.1MansfieldPark Hall4				
Newark & SherwoodCastle963.1MansfieldPenniment513.0Newark & SherwoodMagnus1022.9MansfieldPedfields532.9MansfieldPedfields2332.8AshfieldSutton in Ashfield East2332.8AshfieldHucknall East1622.8GedlingNetwark & SherwoodDevon1002.8Newark & SherwoodDevon1002.8MansfieldMurket Warsop562.8GedlingKillisick452.8BroxtoweEastwood South1552.7BassetlawHarworth1312.7AshfieldHucknall Central1212.6AshfieldKirkby in Ashfield West1162.6BassetlawLangold422.6BassetlawLangold1212.6AshfieldSutton in Ashfield Central1792.5BroxtoweStapleford North762.3GedlingDaybrook762.3MansfieldNetwark & SherwoodBridge76GedlingDaybrook762.3MansfieldNetwark332.3Newark & SherwoodBridge762.2GastlawMalfield North1432.1BroxtoweBeston Rylands852.1MansfieldNetwark1442.0BroxtoweBeeston Rylands852.1				
MansfieldPenniment513.0MansfieldMeden473.0Newark & ShenwoodMagnus1022.9MansfieldPeafields532.9AshfieldSutton in Ashfield East2332.8AshfieldHucknall East1622.8GedlingNetherfield and Colwick1482.8Newark & SherwoodDevon1002.8MansfieldMurket Warsop562.8GedlingKillisick452.8BroxtoweEastwood South1552.7Newark & SherwoodBoughton842.7AshfieldHucknall Central1212.6AshfieldHucknall Central1212.6AshfieldKirkby in Ashfield West1162.6BassetlawLangold422.6AshfieldSutton in Ashfield Central1792.5BroxtoweStapleford North702.5GedlingBonington1052.4GedlingNewstead352.3MansfieldRacecourse442.2AshfieldSutton in Ashfield North1432.1BroxtoweBeeston Rylands852.1MansfieldRacecourse442.2AshfieldSutton in Ashfield North1432.1MansfieldRacecourse442.2AshfieldSutton in Ashfield North1432.1MansfieldRacecourse44				
MansfieldMeden473.0Newark & SherwoodMagnus1022.9AshfieldPeafields532.9AshfieldSutton in Ashfield East2332.8AshfieldHucknall East1622.8GedlingNetherfield and Colwick1482.8Newark & SherwoodDevon1002.8MansfieldBull Form and Pleasley Hill612.8MansfieldBull Form and Pleasley Hill612.8MansfieldBull Form and Pleasley Hill562.8GedlingKillisick452.8BroxtoweEastwood South1552.7BassetlawHarworth1312.7Newark & SherwoodBoughton842.7AshfieldHucknall Central1212.6AshfieldKirkby in Ashfield West1162.6AshfieldSutton in Ashfield Central1792.5BroxtoweStapleford North702.5BroxtoweStapleford North762.3MansfieldNetherfield402.3BassetlawMisterton332.3BassetlawMisterton332.3MansfieldNetterfield422.1MansfieldNetterfield432.1MansfieldRacecourse442.2AshfieldSutton in Ashfield North1432.1BroxtoweBeeston Rylands852.1Mansfield <t< td=""><td></td><td></td><td></td><td></td></t<>				
Newark & SherwoodMagnus1022.9MansfieldPedifelds532.9AshfieldSutton in Ashfield East2332.8AshfieldHucknall East1622.8GedlingNetherfield and Colwick1482.8Newark & SherwoodDevon1002.8MansfieldBull Farm and Pleasley Hill612.8MansfieldMarket Warsop562.8GedlingKillisick452.8BroxtoweEastwood South1552.7BassetlawHarworth1312.7Newark & SherwoodBoughton842.7AshfieldHucknall Central1212.6AshfieldKirkby in Ashfield West1162.6BassetlawLangold422.6AshfieldKirkby in Ashfield Central1792.5BroxtoweStapleford North702.5GedlingDanjoton1052.4GedlingNetwerfield402.3GedlingNetwerfield332.3BassetlawMisterton332.3BassetlawMisterton332.3GedlingNetwerfield432.1MansfieldSandhurst432.1MansfieldSandhurst432.1MansfieldPark Hall422.0BroxtoweBeeston Rylands852.1MansfieldPark Hall422.0Broxtow				
MansfieldPeafields532.9AshfieldSutton in Ashfield East2332.8AshfieldHucknall East1622.8GedlingNetherfield and Colwick1482.8Newark & SherwoodDevon1002.8MansfieldBull Farm and Pleasley Hill612.8GedlingKillisick452.8GedlingKillisick452.8BroxtoweEastwood South1552.7BassetlawHarworth1312.7Newark & SherwoodBoughton842.7AshfieldHucknall Central1212.6AshfieldKirkby in Ashfield West1162.6AshfieldKirkby in Ashfield West1162.6AshfieldSutton in Ashfield Central1792.5BroxtoweStapleford North702.5GedlingBonington1052.4GedlingDaybrook762.3MansfieldNetherfield402.3GedlingNewstead352.3Newark & SherwoodBridge762.2MansfieldRacecourse442.2AshfieldSutton in Ashfield North1432.1MansfieldNetherfield402.3GedlingNewstead352.3Newark & SherwoodBridge762.2MansfieldPark Hall422.0BroxtoweBeeston North432.1<				
AshfieldSutton in Ashfield East2332.8AshfieldHucknall East1622.8GedlingNetherfield and Colwick1482.8Newark & SherwoodDevon1002.8MansfieldBull Farm and Pleasley Hill612.8MansfieldMarket Warsop562.8GedlingKillisick452.8BroxtoweEastwood South1552.7BassetlawHarworth1312.7AshfieldKultsick422.6AshfieldKirkby in Ashfield West1162.6BassetlawLangold422.6AshfieldSutton in Ashfield Central1792.5BroxtoweStapleford North702.5GedlingBonington1052.4GedlingDaybrook762.3MansfieldNetherfield402.3GedlingNewstead352.3BassetlawBirdge762.2MansfieldSutton in Ashfield North1432.1MansfieldNetherfield North1432.1MansfieldSandhurst432.1MansfieldPark Hall422.0BroxtoweBeeston Rylands852.1MansfieldPark Hall422.0BroxtoweCarlton852.0GedlingCarlton852.0BroxtoweGeeston North812.0Broxtowe<		-		
AshfieldHucknall East1622.8GedlingNetherfield and Colwick1482.8Newark & SherwoodDevon1002.8MansfieldBull Farm and Pleasley Hill612.8MansfieldMarket Warsop562.8GedlingKillisick452.8BroxtoweEastwood South1552.7BassetlawHarworth1312.7Newark & SherwoodBoughton842.7AshfieldHucknall Central1212.6AshfieldKirkby in Ashfield West1162.6BassetlawLangold422.6AshfieldStapleford North702.5BroxtoweStapleford North702.5BroxtoweStapleford North762.3GedlingBonington1052.4GedlingDaybrook762.3MansfieldNetherfield402.3GedlingNewstead352.3BassetlawMisterton332.3Newark & SherwoodBridge762.2MansfieldSutton in Ashfield North1432.1BroxtoweBeeston Rylands852.1MansfieldSutton in Ashfield North1432.1BroxtoweBeeston Rylands852.1MansfieldSutton in Ashfield North992.0AshfieldHucknall North902.0GedlingCarlton87 <td< td=""><td></td><td></td><td></td><td></td></td<>				
GedlingNetherfield and Colwick1482.8Newark & SherwoodDevon1002.8MansfieldBull Farm and Pleasley Hill612.8MansfieldMarket Warsop562.8GedlingKillisick452.8BroxtoweEastwood South1552.7BassetlawHarworth1312.7Newark & SherwoodBoughton842.7AshfieldHucknall Central1212.6AshfieldKirkby in Ashfield West1162.6BassetlawLangold422.6AshfieldSutton in Ashfield Central1792.5BroxtoweStapleford North702.5GedlingDanington1052.4GedlingDaybrook762.3MansfieldNetherfield402.3GedlingNewstead352.3BessetlawMisterton332.3Newark & SherwoodBridge762.2AshfieldSutton in Ashfield North1432.1BroxtoweBeeston Rylands852.1MansfieldSandhurst432.1AshfieldSutton in Ashfield North1432.1BroxtoweBeeston Rylands852.1AshfieldSutton in Ashfield North1432.1BroxtoweBeeston Rylands852.1AshfieldHucknall North992.0AshfieldHucknall North <t< td=""><td></td><td></td><td></td><td></td></t<>				
Newark & SherwoodDevon1002.8MansfieldBull Farm and Pleasley Hill612.8MansfieldMarket Warsop562.8GedlingKillisick452.8BroxtoweEastwood South1552.7BassetlawHarworth1312.7Newark & SherwoodBoughton842.7Newark & SherwoodBoughton842.7AshfieldHucknall Central1212.6AshfieldKirkby in Ashfield West1162.6AsssetlawLangold422.6AshfieldSutton in Ashfiel Central1792.5GedlingBonington1052.4GedlingDaybrook762.3MansfieldNetherfield402.3GedlingNewstead352.3BassetlawMisterton332.3Newark & SherwoodBridge762.2MansfieldSutton in Ashfield North1432.1BroxtoweBeeston Rylands852.1MansfieldSundhurst432.1MansfieldPark Hall422.0BroxtoweChilwell West992.0AshfieldHucknall North912.0BroxtoweChilwell West992.0AshfieldHucknall North922.0BroxtoweChilwell West992.0BroxtoweBeeston North812.0Broxto				
MansfieldBull Farm and Pleasley Hill612.8MansfieldMarket Warsop562.8GedlingKillsick452.8BroxtoweEastwood South1552.7BassetlawHarworth1312.7Newark & SherwoodBoughton842.7AshfieldHucknoll Central1212.6AshfieldKirkby in Ashfield West1162.6BassetlawLangold422.6AshfieldSutton in Ashfield Central1792.5BroxtoweStapleford North702.5GedlingDaybrook762.3MansfieldNetherfield402.3GedlingNewstead352.3BassetlawMisterton332.3Newark & SherwoodBridge762.2MansfieldNewstead352.1MansfieldSutton in Ashfield North1432.1MansfieldSutton in Ashfield North1432.1MansfieldSandhurst432.1MansfieldPark Hall422.1AshfieldHucknall North902.0BroxtoweBeeston Rylands852.0BroxtoweGeelingCarton872.0Newark & SherwoodOllerton852.0BroxtoweBeeston North812.0BroxtoweBeeston North812.0BroxtoweBeeston North812.0 </td <td>0</td> <td></td> <td></td> <td></td>	0			
Mansfield         Market Warsop         56         2.8           Gedling         Killisick         45         2.8           Broxtowe         Eastwood South         155         2.7           Bassetlaw         Harworth         131         2.7           Newark & Sherwood         Boughton         84         2.7           Ashfield         Hucknall Central         121         2.6           Ashfield         Hucknall Central         121         2.6           Ashfield         Kirkby in Ashfield West         116         2.6           Bassetlaw         Langold         42         2.6           Ashfield         Sutton in Ashfield Central         179         2.5           Broxtowe         Stapleford North         70         2.5           Gedling         Bonington         105         2.4           Gedling         Daybrook         76         2.3           Mansfield         Netterfield         40         2.3           Bassetlaw         Misterton         33         2.3           Bassetlaw         Misterton         33         2.3           Newark & Sherwood         Bridge         76         2.2           Mansfield				
GedlingKillisick452.8BroxtoweEastwood South1552.7BassetlawHarworth1312.7Newark & SherwoodBoughton842.7AshfieldHucknall Central1212.6AshfieldKirkby in Ashfield West1162.6BassetlawLangold422.6AshfieldSutton in Ashfield Central1792.5BroxtoweStapleford North702.5GedlingBonington1052.4GedlingDaybrook762.3MansfieldNetherfield402.3GedlingNewstead352.3BassetlawMisterton332.3Newark & SherwoodBridge762.2MansfieldRacecourse442.2AshfieldSauton in Ashfield North1432.1BroxtoweBeeston Rylands852.1MansfieldSaudhurst432.1MansfieldHucknall West1242.0BroxtoweCarlton872.0BroxtoweCarlton852.0BroxtoweBeeston North812.0BassetlawWorksop East782.0BassetlawCarlton682.0GedlingCarlton852.0BroxtoweBeeston North812.0BassetlawWorksop East782.0BassetlawCarlton642.0				
BroxtoweEastwood South1552.7BassetlawHarworth1312.7Newark & SherwoodBoughton842.7AshfieldHucknall Central1212.6AshfieldKirkby in Ashfield West1162.6BassetlawLangold422.6AshfieldSutton in Ashfield Central1792.5BroxtoweStapleford North702.5GedlingBonington1052.4GedlingDaybrook762.3MansfieldNetherfield402.3GedlingNewstead352.3BassetlawMisterton332.3Newark & SherwoodBridge762.2MansfieldRacecourse442.2AshfieldSutton in Ashfield North1432.1BroxtoweBeeston Rylands852.1MansfieldSandhurst432.1MansfieldPark Hall422.0BroxtoweChilwell West992.0AshfieldHucknall North922.0BroxtoweChilwell West992.0GedlingCarlton852.0BroxtoweBeeston North812.0BroxtoweBeeston North812.0BassetlawWorksop East782.0BassetlawCarlton682.0GedlingCarlton682.0GedlingCarlton64 <td< td=""><td></td><td></td><td></td><td></td></td<>				
BassetlawHarworth1312.7Newark & SherwoodBoughton842.7AshfieldHucknall Central1212.6AshfieldKirkby in Ashfield West1162.6BassetlawLangold422.6AshfieldSutton in Ashfield Central1792.5BroxtoweStapleford North702.5GedlingBonington1052.4GedlingDaybrook762.3MansfieldNetherfield402.3GedlingNewstead352.3BassetlawMisterton332.3Newark & SherwoodBridge762.2MansfieldSutton in Ashfield North1432.1BroxtoweBeeston Rylands852.1MansfieldSandhurst432.1MansfieldPark Hall422.1AshfieldPark Hall422.0BroxtoweChilwell West992.0BroxtoweCarlton872.0Newark & SherwoodOllerton852.0BroxtoweBeeston North812.0BroxtoweBeeston North812.0BroxtoweBeeston North812.0BroxtoweBeeston North812.0BroxtoweBeeston North812.0BroxtoweBeeston North812.0BroxtoweBeeston North812.0BroxtoweBeeston Nort	-			
Newark & SherwoodBoughton842.7AshfieldHucknall Central1212.6AshfieldKirkby in Ashfield West1162.6BassetlawLangold422.6AshfieldSutton in Ashfield Central1792.5BroxtoweStapleford North702.5GedlingDaybrook762.3MansfieldNetherfield402.3GedlingNewstead352.3BassetlawMisterton332.3Newark & SherwoodBridge762.2MansfieldRacecourse442.2AshfieldSutton in Ashfield North1432.1BroxtoweBeeston Rylands852.1MansfieldSandhurst432.1MansfieldHucknall West422.1MansfieldSandhurst432.1MansfieldHucknall North1242.00BroxtoweChilwell West992.00AshfieldHucknall North902.00GedlingCarlton872.00BroxtoweBeeston North852.00BroxtoweBeeston North852.00BroxtoweBeeston North812.00BroxtoweBeeston North852.00BroxtoweBeeston North812.00BassetlawCarlton682.00BassetlawCarlton682.00BassetlawCa				
AshfieldHucknall Central1212.6AshfieldKirkby in Ashfield West1162.6BassetlawLangold422.6AshfieldSutton in Ashfield Central1792.5BroxtoweStapleford North702.5GedlingBonington1052.4GedlingDaybrook762.3MansfieldNetherfield402.3GedlingNewstead352.3BassetlawMisterton332.3Newark & SherwoodBridge762.2MansfieldRacecourse442.2AshfieldSutton in Ashfield North1432.1BroxtoweBeeston Rylands852.1MansfieldSutton in Ashfield North1242.00BroxtoweBeeston Rylands852.1MansfieldSutton in Ashfield North1242.00BroxtoweChilwell West292.00AshfieldHucknall North902.00GedlingCarlton872.00Newark & SherwoodOllerton852.00BroxtoweBeeston North852.00BroxtoweBeeston North852.00BroxtoweBeeston North852.00BroxtoweBeeston North852.00BroxtoweBeeston North852.00BroxtoweBeeston North852.00BroxtoweBeeston North852.00				
AshfieldKirkby in Ashfield West1162.6BassetlawLangold422.6AshfieldSutton in Ashfield Central1792.5BroxtoweStapleford North702.5GedlingBonington1052.4GedlingDaybrook762.3MansfieldNetherfield402.3GedlingNewstead352.3BassetlawMisterton332.3Newark & SherwoodBridge762.2MansfieldRacecourse442.2AshfieldSutton in Ashfield North1432.1BroxtoweBeeston Rylands852.1MansfieldPark Hall422.1AshfieldHucknall West1242.0BroxtoweChilwell West992.0AshfieldHucknall North902.0BroxtoweChilwell West852.0BroxtoweBeeston North852.0BroxtoweBeeston North812.0BroxtoweBeeston North812.0BassetlawWorksop East782.0BassetlawCarlton682.0GedlingPhoenix642.0		-		
BassetlawLangold422.6AshfieldSutton in Ashfield Central1792.5BroxtoweStapleford North702.5GedlingBonington1052.4GedlingDaybrook762.3MansfieldNetherfield402.3GedlingNewstead352.3BassetlawMisterton332.3Newark & SherwoodBridge762.2MansfieldRacecourse442.2AshfieldSutton in Ashfield North1432.1BroxtoweBeeston Rylands852.1MansfieldSandhurst432.1MansfieldPark Hall422.1AshfieldHucknall West1242.0BroxtoweChilwell West992.0GedlingCarlton872.0BroxtoweOllerton852.0BroxtoweBeeston North812.0BroxtoweGellingCarlton682.0GedlingCarlton682.0BroxtoweGeast782.0BroxtoweBeeston North812.0BroxtoweCarlton682.0BroxtoweCarlton682.0BroxtoweCarlton682.0BroxtoweGelingPhoenix642.0				
AshfieldSutton in Ashfield Central1792.5BroxtoweStapleford North702.5GedlingBonington1052.4GedlingDaybrook762.3MansfieldNetherfield402.3GedlingNewstead352.3BassetlawMisterton332.3Newark & SherwoodBridge762.2AshfieldSutton in Ashfield North1432.1BroxtoweBeeston Rylands852.1MansfieldSandhurst432.1MansfieldPark Hall422.1AshfieldHucknall West992.0GedlingCarlton872.0BroxtoweOllerton852.0BroxtoweBeeston North812.0BroxtoweBeeston North812.0BroxtoweCarlton682.0GedlingCarlton682.0GedlingPhoenix642.0				
BroxtoweStapleford North702.5GedlingBonington1052.4GedlingDaybrook762.3MansfieldNetherfield402.3GedlingNewstead352.3BassetlawMisterton332.3Newark & SherwoodBridge762.2MansfieldRacecourse442.2AshfieldSutton in Ashfield North1432.1BroxtoweBeeston Rylands852.1MansfieldSandhurst432.1MansfieldPark Hall422.1AshfieldHucknall West992.0BroxtoweChilwell West992.0GedlingCarlton872.0BroxtoweBeeston North812.0BroxtoweBeeston North812.0BroxtoweCarlton682.0GedlingCarlton682.0BroxtoweBeeston North812.0BroxtoweGedlingCarlton682.0BroxtoweGarlton682.0BroxtoweGarlton682.0BroxtoweGarlton682.0BroxtoweGedlingCarlton68GedlingPhoenix642.0		5		
GedlingBonington1052.4GedlingDaybrook762.3MansfieldNetherfield402.3GedlingNewstead352.3BassetlawMisterton332.3Newark & SherwoodBridge762.2MansfieldRacecourse442.2AshfieldSutton in Ashfield North1432.1BroxtoweBeeston Rylands852.1MansfieldSandhurst432.1MansfieldPark Hall422.1AshfieldHucknall West1242.0BroxtoweChilwell West992.0AshfieldHucknall North902.0GedlingCarlton872.0Newark & SherwoodOllerton852.0BroxtoweBeeston North812.0BassetlawWorksop East782.0BassetlawCarlton682.0GedlingPhoenix642.0				
GedlingDaybrook762.3MansfieldNetherfield402.3GedlingNewstead352.3BassetlawMisterton332.3Newark & SherwoodBridge762.2MansfieldRacecourse442.2AshfieldSutton in Ashfield North1432.1BroxtoweBeeston Rylands852.1MansfieldSandhurst432.1MansfieldPark Hall422.1AshfieldHucknall West1242.0BroxtoweChilwell West992.0AshfieldHucknall North902.0GedlingCarlton872.0Newark & SherwoodOllerton852.0BroxtoweBeeston North812.0BassetlawWorksop East782.0BassetlawCarlton682.0GedlingPhoenix642.0		•	105	
MansfieldNetherfield402.3GedlingNewstead352.3BassetlawMisterton332.3Newark & SherwoodBridge762.2MansfieldRacecourse442.2AshfieldSutton in Ashfield North1432.1BroxtoweBeeston Rylands852.1MansfieldSandhurst432.1MansfieldPark Hall422.1AshfieldHucknall West992.0BroxtoweChilwell West992.0GedlingCarlton872.0Newark & SherwoodOllerton852.0BroxtoweBeeston North812.0BassetlawWorksop East782.0GedlingCarlton682.0GedlingPhoenix642.0	0		76	
GedlingNewstead352.3BassetlawMisterton332.3Newark & SherwoodBridge762.2MansfieldRacecourse442.2AshfieldSutton in Ashfield North1432.1BroxtoweBeeston Rylands852.1MansfieldSandhurst432.1MansfieldPark Hall422.1AshfieldHucknall West992.0BroxtoweChilwell West992.0BroxtoweChilwell West992.0GedlingCarlton872.0BroxtoweBeeston North812.0BroxtoweBeeston North812.0BroxtoweCarlton852.0BroxtoweGeeston North812.0BassetlawWorksop East782.0BassetlawCarlton682.0GedlingPhoenix642.0	-		40	
BassetlawMisterton332.3Newark & SherwoodBridge762.2MansfieldRacecourse442.2AshfieldSutton in Ashfield North1432.1BroxtoweBeeston Rylands852.1MansfieldSandhurst432.1MansfieldPark Hall422.1AshfieldHucknall West1242.0BroxtoweChilwell West992.0AshfieldHucknall North902.0GedlingCarlton872.0Newark & SherwoodOllerton852.0BroxtoweBeeston North812.0BassetlawWorksop East782.0GedlingCarlton682.0GedlingPhoenix642.0	Gedling	Newstead	35	
Newark & SherwoodBridge762.2MansfieldRacecourse442.2AshfieldSutton in Ashfield North1432.1BroxtoweBeeston Rylands852.1MansfieldSandhurst432.1MansfieldPark Hall422.1AshfieldHucknall West1242.0BroxtoweChilwell West992.0AshfieldHucknall North902.0GedlingCarlton872.0Newark & SherwoodOllerton852.0BroxtoweBeeston North812.0BassetlawWorksop East782.0GedlingCarlton682.0BassetlawPhoenix642.0	-			
MansfieldRacecourse442.2AshfieldSutton in Ashfield North1432.1BroxtoweBeeston Rylands852.1MansfieldSandhurst432.1MansfieldPark Hall422.1AshfieldHucknall West1242.0BroxtoweChilwell West992.0AshfieldHucknall North902.0GedlingCarlton872.0Newark & SherwoodOllerton852.0BroxtoweBeeston North812.0BassetlawWorksop East782.0GedlingCarlton682.0BassetlawCarlton642.0	Newark & Sherwood		76	
BroxtoweBeeston Rylands852.1MansfieldSandhurst432.1MansfieldPark Hall422.1AshfieldHucknall West1242.0BroxtoweChilwell West992.0AshfieldHucknall North902.0GedlingCarlton872.0Newark & SherwoodOllerton852.0BroxtoweBeeston North812.0BassetlawWorksop East782.0GedlingCarlton682.0BassetlawCarlton682.0GedlingPhoenix642.0	Mansfield	-	44	
MansfieldSandhurst432.1MansfieldPark Hall422.1AshfieldHucknall West1242.0BroxtoweChilwell West992.0AshfieldHucknall North902.0GedlingCarlton872.0Newark & SherwoodOllerton852.0BroxtoweBeeston North812.0BassetlawWorksop East782.0GedlingCarlton682.0BassetlawGarlton642.0	Ashfield	Sutton in Ashfield North	143	2.1
MansfieldSandhurst432.1MansfieldPark Hall422.1AshfieldHucknall West1242.0BroxtoweChilwell West992.0AshfieldHucknall North902.0GedlingCarlton872.0Newark & SherwoodOllerton852.0BroxtoweBeeston North812.0BassetlawWorksop East782.0GedlingCarlton682.0BassetlawCarlton642.0	Broxtowe	Beeston Rylands	85	2.1
MansfieldPark Hall422.1AshfieldHucknall West1242.0BroxtoweChilwell West992.0AshfieldHucknall North902.0GedlingCarlton872.0Newark & SherwoodOllerton852.0BroxtoweBeeston North812.0BassetlawWorksop East782.0GedlingCarlton682.0BassetlawCarlton642.0	Mansfield	-	43	2.1
BroxtoweChilwell West992.0AshfieldHucknall North902.0GedlingCarlton872.0Newark & SherwoodOllerton852.0BroxtoweBeeston North812.0BassetlawWorksop East782.0BassetlawCarlton682.0GedlingPhoenix642.0	Mansfield	Park Hall	42	
AshfieldHucknall North902.0GedlingCarlton872.0Newark & SherwoodOllerton852.0BroxtoweBeeston North812.0BassetlawWorksop East782.0BassetlawCarlton682.0GedlingPhoenix642.0	Ashfield	Hucknall West	124	2.0
GedlingCarlton872.0Newark & SherwoodOllerton852.0BroxtoweBeeston North812.0BassetlawWorksop East782.0BassetlawCarlton682.0GedlingPhoenix642.0	Broxtowe	Chilwell West	99	2.0
Newark & SherwoodOllerton852.0BroxtoweBeeston North812.0BassetlawWorksop East782.0BassetlawCarlton682.0GedlingPhoenix642.0	Ashfield	Hucknall North	90	2.0
BroxtoweBeeston North812.0BassetlawWorksop East782.0BassetlawCarlton682.0GedlingPhoenix642.0	Gedling	Carlton	87	2.0
BassetlawWorksop East782.0BassetlawCarlton682.0GedlingPhoenix642.0	Newark & Sherwood	Ollerton	85	2.0
BassetlawWorksop East782.0BassetlawCarlton682.0GedlingPhoenix642.0	Broxtowe	Beeston North	81	
BassetlawCarlton682.0GedlingPhoenix642.0	Bassetlaw		78	
Gedling Phoenix 64 2.0		•		
•	Gedling	Phoenix	64	
	Mansfield	Yeoman Hill	50	2.0

#### WARD RATES RANKED IN DESCENDING ORDER

DISTRICT	WARD	NUMBER	EST. %
Ashfield	Jacksdale	40	2.0
Bassetlaw	Worksop North West	93	1.8
Gedling	Carlton Hill	87	1.8
Rushcliffe	Trent Bridge	67	1.8
Gedling	Valley	50	1.8
Ashfield	Sutton in Ashfield West	133	1.3
Broxtowe	Cossall and Kimberley	74	1.7
Bassetlaw	East Retford East	74 73	1.7
Gedling	St Marys	73	1.7
Newark & Sherwood	•	53	1.7
	Clipstone Briels Kile	34	
Mansfield	Brick Kiln	23	1.7
Mansfield			1.7
Broxtowe	Stapleford South West	60	1.6
Bassetlaw	Worksop North East	59	1.6
Broxtowe	Beeston Central	57	1.6
Bassetlaw	East Retford West	50	1.6
Bassetlaw	East Retford South	43	1.6
Ashfield	Kirkby in Ashfield Central	72	1.5
Newark & Sherwood	Rainworth	70	1.5
Newark & Sherwood	Balderton West	45	1.5
Newark & Sherwood	Blidworth	43	1.5
Gedling	St James	38	1.5
Mansfield	Kingsway	29	1.5
Mansfield	Newlands	29	1.5
Broxtowe	Brinsley	21	1.5
Rushcliffe	Cotgrave	67	1.4
Ashfield	Selston	58	1.4
Gedling	Gedling	57	1.4
Newark & Sherwood	Edwinstowe	45	1.4
Mansfield	Ling Forest	23	1.4
Ashfield	Woodhouse	60	1.3
Bassetlaw	East Retford North	49	1.3
Rushcliffe	Bingham West	41	1.3
Broxtowe	Stapleford South East	41	1.3
Mansfield	Warsop Carrs	27	1.3
Bassetlaw	Ranskill	19	1.3
Broxtowe	Trowell	19	1.3
Gedling	Bestwood Village	16	1.3
Gedling	Woodborough	14	1.3
Newark & Sherwood	Beacon	61	1.2
Gedling	Porchester	54	1.2
Broxtowe	Nuthall East and Strelley	41	1.2
Gedling	Kingswell	36	1.2
Rushcliffe	Keyworth South	35	1.2
Mansfield	Sherwood	22	1.2
Mansfield	Lindhurst	20	1.2
Gedling	Mapperley Plains	50	1.1
Bassetlaw	Worksop South	49	1.1
Newark & Sherwood	Balderton North	33	1.1
Bassetlaw	Tuxford and Trent	31	1.1
Rushcliffe	Wiverton	26	1.1
Broxtowe	Eastwood North and Greasley (Beauvale)	22	1.1

#### WARD RATES RANKED IN DESCENDING ORDER

DISTRICT	WARD	NUMBER	EST. %
Broxtowe	Awsworth	16	1.1
Bassetlaw	Sturton	15	1.1
Newark & Sherwood	Farnsfield and Bilsthorpe	49	1.0
Broxtowe	Beeston West	38	1.0
Rushcliffe	Gamston	36	1.0
Broxtowe	Chilwell East	32	1.0
Rushcliffe	Bingham East	26	1.0
Mansfield	Maun Valley	18	1.0
Gedling	Calverton	41	0.9
Broxtowe	Greasley (Giltbrook and Newthorpe)	36	0.9
Newark & Sherwood	Farndon	35	0.9
Rushcliffe	Lady Bay	33	0.9
Rushcliffe	Compton Acres	28	0.9
Rushcliffe	Trent	26	0.9
Rushcliffe	Lutterell	21	0.9
Newark & Sherwood	Winthorpe	15	0.9
Mansfield	Manor	13	0.9
Bassetlaw	Blyth	12	0.9
Bassetlaw	Worksop North	48	0.8
Rushcliffe	Ruddington	38	0.8
Broxtowe	Bramcote	33	0.8
Broxtowe	Nuthall West and Greasley (Wathall)	24	0.8
Rushcliffe	Edwalton Village	18	0.8
Mansfield	Holly	16	0.8
Bassetlaw	Beckingham	10	0.8
Bassetlaw	Welbeck	10	0.8
Bassetlaw	Clayworth	9	0.8
Rushcliffe	Melton	22	0.8
Rushcliffe	Abbey	19	0.7
Mansfield	Kings Walk	16	0.7
Bassetlaw	Sutton	16	0.7
Ashfield	Underwood	10	0.7
Newark & Sherwood	Sutton-on-Trent	12	0.7
Broxtowe	Attenborough	10	0.7
Bassetlaw	Everton	10	0.7
Rushcliffe	Gotham	9	0.7
Rushcliffe	Leake	25	0.6
Gedling	Woodthorpe	23	0.6
Newark & Sherwood	Collingham and Meering	16	0.6
Rushcliffe	Manvers	14	0.6
Mansfield	Eakring	14	0.6
Mansfield	Grange Farm	10	0.6
Mansfield	Oakham	10	0.6
Bassetlaw	Rampton	9	0.6
Rushcliffe	Stanford	9	0.6
Newark & Sherwood	Trent	9	0.6
Mansfield	Berry Hill	7	0.6
Rushcliffe	Tollerton	6	0.6
Rushcliffe	Musters	13	0.5
Rusncliffe Mansfield	Hornby	9	0.5
Newark & Sherwood	Southwell West	9	0.5
	Caunton	7	
Newark & Sherwood	Caunton	1	0.5

#### **EST.** % DISTRICT WARD NUMBER Gedling Lambley 7 0.5 Newark & Sherwood Muskham 7 0.5 Rushcliffe Oak 6 0.5 Rushcliffe Keyworth North 4 0.5 Toton and Chilwell Meadows 20 0.4 Broxtowe Newark & Sherwood Lowdham 14 0.4 Gedling Ravenshead 13 0.4 Gedling Burton Joyce and Stoke Bardolph 9 0.4 6 **Bassetlaw** East Markham 0.4 Newark & Sherwood Southwell East 6 0.4 Rushcliffe Thoroton 0.4 6 Rushcliffe Soar Valley 6 0.3 Rushcliffe Cranmer 5 0.3 Nevile 4 0.3 Rushcliffe Newark & Sherwood Southwell North 4 0.3 Rushcliffe Wolds 3 0.2 668 Nottingham Aspley 6.3 580 5.7 Nottingham Bulwell Nottingham Bestwood 591 5.5 Nottingham St Ann's 726 4.9 Nottingham Berridge 642 4.7 Nottingham Arboretum 548 4.6 Nottingham Dales 485 4.4 Nottingham 431 4.2 Bilborough 435 Nottingham Mapperley 4.0 Nottingham Clifton South 311 3.7 Nottingham Basford 386 3.6 Nottingham Bridge 382 3.2 Nottingham **Bulwell Forest** 260 3.1 Nottingham Leen Valley 201 3.0 Nottingham Sherwood 309 2.9 Nottingham Radford and Park 488 2.5 Nottingham Clifton North 209 2.3 Nottingham Wollaton West 115 1.3 Nottingham Dunkirk and Lenton 111 1.1 Nottingham Wollaton East and Lenton Abbey 68 0.8

#### WARD RATES RANKED IN DESCENDING ORDER

# These figures are suppressed as value is 1 or 2.

#### New Disclosure Control Procedures with JSA Claimant Count Data

The procedure follows an interim review of the confidentiality of JSA claimant count data, and is required for compliance with the National Statistics Code of Practice for Data Access and Confidentiality.

The procedure is the primary suppression of any cell count of 1 or 2, which is instead denoted by the symbol '#'. A true value of zero continues to be shown as 0.

#### **Migrant Workers in Nottinghamshire**

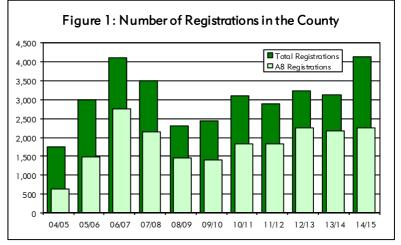
National Insurance Number allocations to overseas nationals entering the UK - 2014/15

This report provides statistics regarding National Insurance Numbers (NINo) allocated to adult overseas nationals entering the United Kingdom during the financial year 2014/15 as released by the Department for Work and Pensions on 21st May 2015.

A NINo is generally required by any overseas national looking to work or claim benefits/tax credits in the UK, including the self employed or students working part time.

The figures provide a measure of in-migration but do not reflect emigration or the overall migrant population.

The figures reflect adult overseas nationals allocated a NINo through the adult registration scheme. In addition there will be a small number of overseas nationals (aged 16-19 years) allocated a NINo automatically through the Juvenile Registration scheme. This occurs when the



individual has previously been allocated a child registration number. These juvenile cases are not captured by the statistics.

Nationally, the total number of NINo registrations to adult overseas nationals entering the UK in 2014/15 was 820,600 an increase of 220,000 (37%) on the previous year and an increase of 393,500 (92%) from 2004/5. was also experienced in Nottinghamshire where there were 4,135 NINo allocations to non-UK nationals registered in the County in 2014/15. This is up by 1,000 from the previous year, an increase of almost 32%.

Of the total, 2,267 or around 55% were from the 'Accession 8' or 'A8' countries which joined the European Union in 2004. This is up by 90 over the year.

when the An increase in number

Table 1: National Insurance Registrations of non-UK Nationals 2014/15

Ashfield	Bassetlaw	Broxtowe	Gedling	Mansfield	Newark & Sherwood	Rushcliffe	Notts County
379	681	561	248	1,376	641	249	4,135
9.2%	16.5%	13.6%	6.0%	33.3%	15.5%	6.0%	100.0%

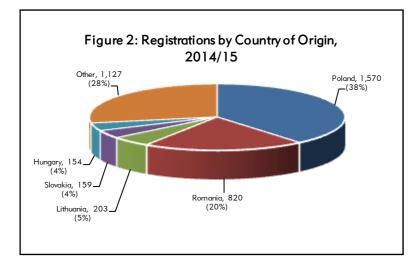


Figure 1 illustrates the trend in the number of NINo allocations for both total registrations and for those people originating from the A8 countries since 2004/05. It can be seen that the number of NINo allocations to people coming from the A8 countries has increased slightly in the last year after showing a small decrease the previous year. Prior to that there had been a continuing decrease to 2009/10 since its previous peak of 4,120 allocations in 2006/07.

The NINo data contains details of the district in which people were living when they registered and this is shown in Table 1.

Of the total 4,135 NINo registrations in the County in 2014/15, the largest proportion (33%) were living in Mansfield. This is followed by Bassetlaw with 16.5% and Newark & Sherwood with 15.5%.

Figure 2 shows NINo registrations by country of origin. As can be seen, the largest number of people (1,570) from any one country originate from Poland. This is down from 1,747 in the previous year and represents 38% of all registrations in the County. Romania is second with 820 registrations and Lithuania is third with 203. Registrations from Romania are up by 618 from last year but Lithuania is down by 35. Slovakia has 159 registrations, up by 9 from last year. There were 154 registrations by people from Hungary, down from 163 last year. The remaining 29% is made up from registrations of people from all other countries.

A similar pattern is evident at the district level. In Bassetlaw for example, over 66% of all NINo registrations were from people originating from Poland. For the other districts in the County the comparable figures are: Mansfield 48%, Ashfield 38%, Newark & Sherwood 29%, Gedling 29%, Broxtowe 5% and Rushcliffe 9%.

Over 71% of NINo registrations in Bassetlaw, 67% in Mansfield and over 58% of registrations in Ashfield were from people originating from the A8 countries.

Broxtowe and to a lesser extent Rushcliffe show a different pattern by having registrations from people who originate from a broader spread of countries.

In Broxtowe, only 5% of registrations were from people originating from Poland whilst 14% were from Hungary,11% were from Romania and 7% from China.

In Rushcliffe, the largest proportion of people from any one country originated from Italy (11%), but there were still sizeable proportions originating from Romania (10%), Poland (9%), Spain (9%) and India (8%).

In total for the County there were 203 registrations from people from Lithuania. Interestingly, 100 or over 49% of them were for people located in Mansfield.

Overall, Broxtowe had registrations from people originating from 34 different countries, followed by Gedling 22, Newark & Sherwood 21, Rushcliffe 21, Ashfield 19, Mansfield 17, and Bassetlaw 15.

information The contained in this report concentrates on the area covered by Nottinghamshire County Council, but readers may be interested to know that there were more NINo registrations in Nottingham City than in the whole of the rest of Nottinghamshire. There were 6,608 registrations in Nottingham in the financial year 2015/15, up from 5,170 last year. The registrations came from people originating from 88 different countries.

Of the total number of NINo registrations in Nottingham, 27% were from Poland, 12.5% from Romania, 5.5% from both Italy and India, 4.5% from Spain and around 3% each from Hungary and China.

Source: 100% extract from National Insurance Recording System

Accession 8 countries comprise of: Czech Republic, Hungary, Poland, Republic of Estonia, Republic of Latvia, Republic of Lithuania, Republic of Slovenia, Slovak Republic.



# Nottinghamshire

#### **Contacting us**

email	les.kightley@nottscc.gov.uk
phone	0115 977 4328
post	Policy, Performance & Research Team,
	Policy, Planning & Corporate Services Dept,
	County Hall, West Bridgford,
	Nottingham NG2 7QP
internet	www.nottinghamshire.gov.uk