

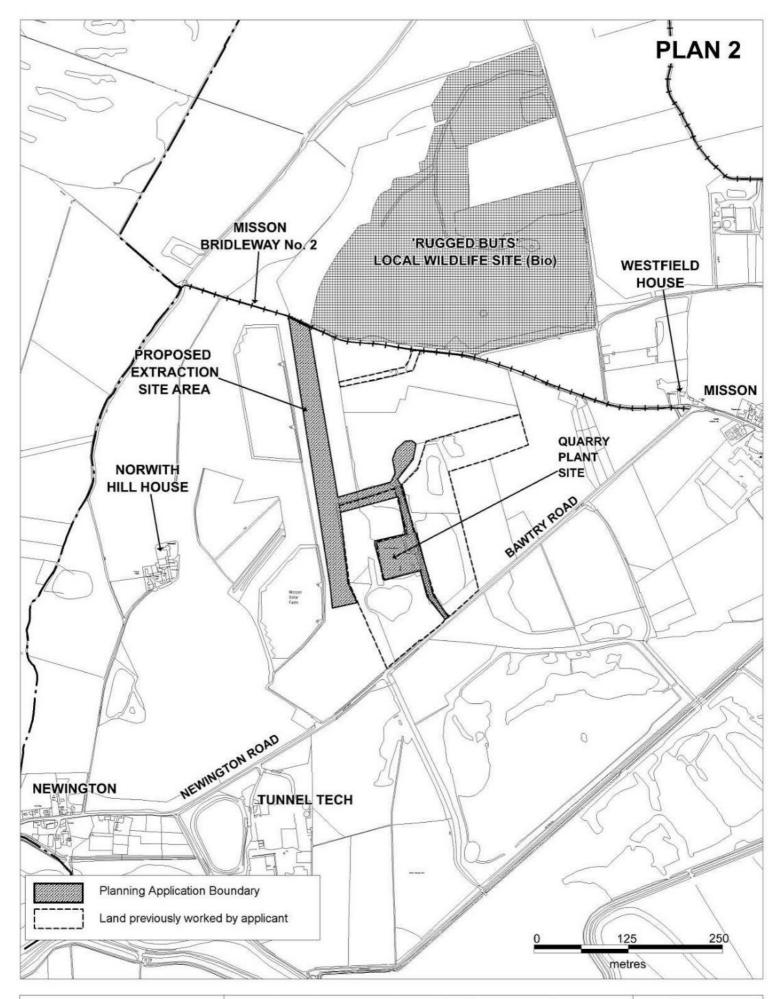


This map is reproduced from Ordnance Survey material with the permission of Ordnance Survey on behalf of the Controller of Her Majesty's Stationery Office © Crown copyright.

Unauthorised reproduction infringes Crown copyright and may lead to prosecution or civil proceedings. (1000019713) (2023)



Scale 1:15,000 Produced by: JW Date: APRIL 2023



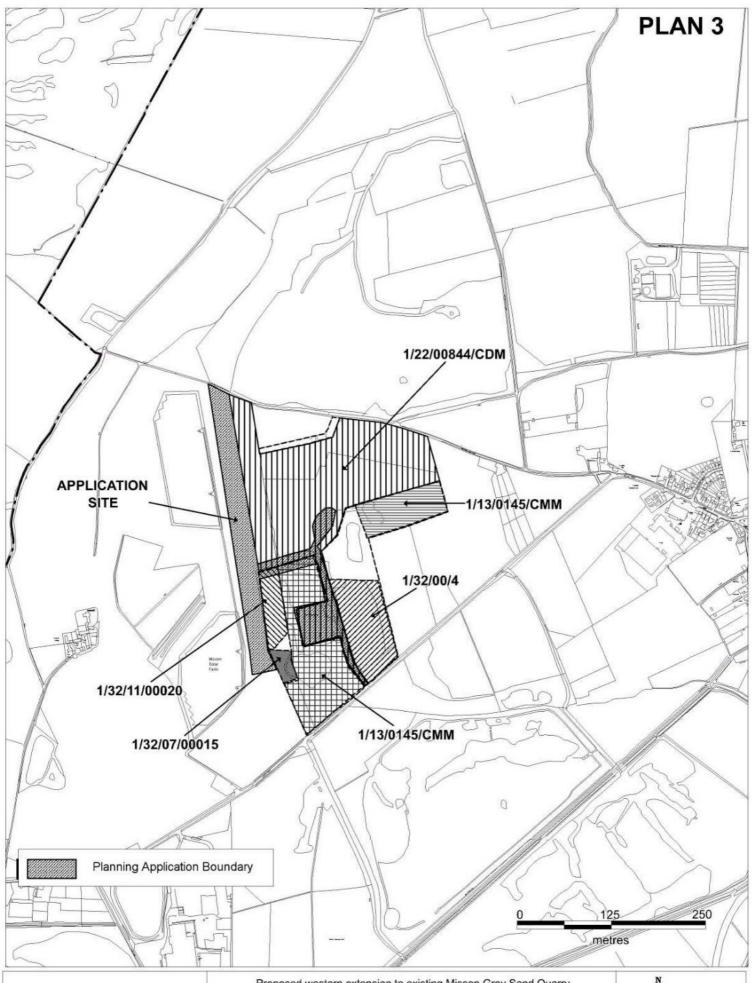


This map is reproduced from Ordnance Survey material with the permission of Ordnance Survey on behalf of the Controller of Her Majesty's Stationery Office © Crown copyright.

Unauthorised reproduction infringes Crown copyright and may lead to prosecution or civil proceedings. (1000019713) (2023)



Scale 1:10,000 Produced by: JW Date: APRIL 2023



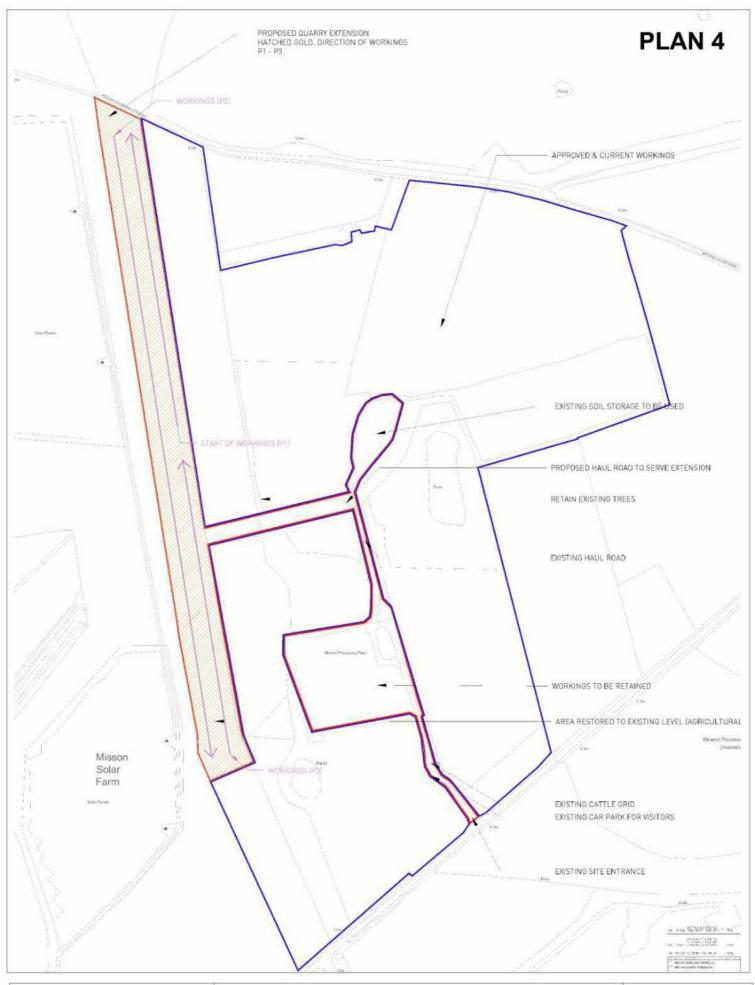



This map is reproduced from Ordnance Survey material with the permission of Ordnance Survey on behalf of the Controller of Her Majesty's Stationery Office © Crown copyright.

Unauthorised reproduction infringes Crown copyright and may lead to prosecution or civil proceedings. (1000019713) (2023)



Scale 1:10,000 Produced by: JW Date: APRIL 2023






This map is reproduced from Ordnance Survey material with the permission of Ordnance Survey on behalf of the Controller of Her Majesty's Stationery Office © Crown copyright.

Unauthorised reproduction infringes Crown copyright and may lead to prosecution or civil proceedings. (1000019713) (2023)



Not to scale for illustration only Produced by: JW Date: APRIL 2023

PLAN 5 TOP OF RESTORED BANK TO BE PLANTED WITH SCRUB & NEW TREES AREA RESTORED TO WOODLAND AND TO ORIGINAL LEVEL (+4.50) SHRUB PLANTING PROPOSED RESTORATION CONTOURS PROPOSED WILDLIFE POND NEW NATIVE HEDGEROW TO BE PLANT ALONG WESTERN BOUNDAR ALL BANKS TO BE PL NTED WITH ACID GRASSLAND SEED MIX & HEATHER PROPOSED RESTORATION CONTOURS TO BE CONSTRUCTED TO TIE INTO PREVIOUSLY APPROVED RESTORATION SCHEME DESIGNED BY OTHERS AREA RESTORED GROUND LE STO TIE IN TO APPROVED (+1.5m A ALL BANKS TO BE PLANTED WITH ACID GRASSLAND SEED MIX & HEATHER BRAS PLANTING RETAIN EXISTING TREES TOP OF RESTORED BANK TO BE PLANTED WITH SCRUB & NEW TREES ALL BANKS TO BE PLANTED WITH ACID GRASSLAND SEED MIX & HEATHER BRASHING AREA RESTORED GROUND LEVELS TO TIE IN TO APPROVED [+1.5m AOD] PROPOSED WILDLIFE POND RELOCATE EXISTING SANDMARTIN FACE TO THIS LOCATION SHRUB PLANTING AREA RESTORED NO HIGHER THAN THE EXISTING FINISHED GROUND LEVEL [SCRUB LAND] NEW HEDGE ALONG WESTERN BOUNDARY POINTS A-B 110 CACO 4000 a maderies. 95, 40 and 21 and 18 24 (1957) 1944 2 (1957) 24 (1957) 1944 2 (1957) 1848



Proposed western extension to existing Misson Grey Sand Quarry incorporating modifications to previously approved restoration schemes Misson Sand and Gravel, Bawtry Road, Misson, Nottinghamshire.

Application No.'s 1/15/01574/CDM and 1/32/11/00020

This map is reproduced from Ordnance Survey material with the permission of Ordnance Survey on behalf of the Controller of Her Majesty's Stationery Office © Crown copyright.

Unauthorised reproduction infringes Crown copyright and may lead to prosecution or civil proceedings. (1000019713) (2023)



Not to scale for illustration only Produced by: JW Date: APRIL 2023