Appendix B. Waste facilities in Rushcliffe

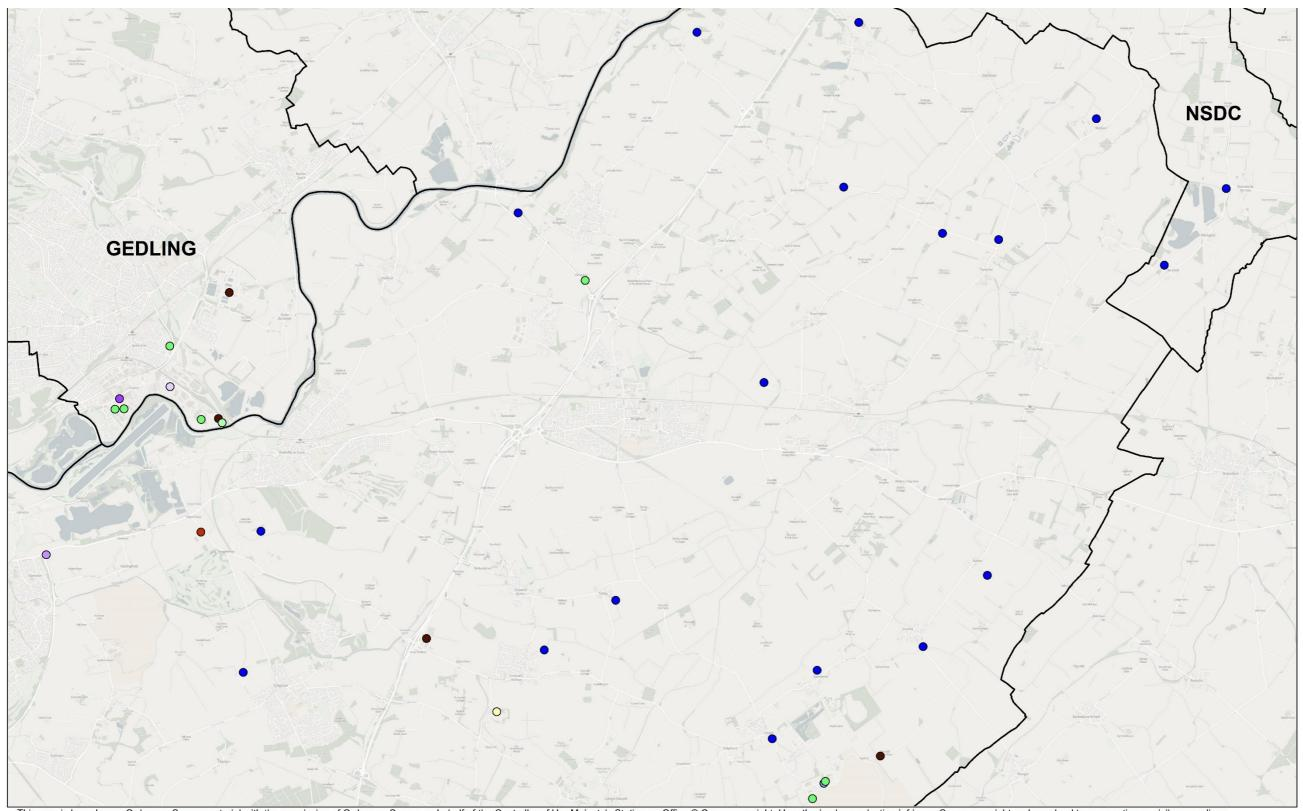
Site Name	Location	Site Category	Estimated operational capacity	Status
Aslockton Sewage Treatment Works	Moor Lane, Aslockton	Sewage Treatment Works	-	Operational
B Allsops and Sons/ Gl;en Barry Metals	The Recycling Centre, Langar North Trading Estate, Harby Road, Langar	Recycling	12,254tpa	Operational
Barnstone (Main Road) Sewage Treatment Works	Land off Main Road, Barnstone	Sewage Treatment Works	-	Operational
Booth Metals/ The Stables	Brunts Lane, East Bridgford	Recycling	-	Operational
Bunny Hill Pet Crematorium	Bunny Hill, Costock	Disposal	-	Operational
Bunny Materials Recycling Facility/ Johnsons Aggregates	Bunny Brickworks, Bunny	Transfer	253,202tpa	Operational
Canalside Industrial Park	Kinoulton Road, Cropwell Bishop	Landfill	-	Permitted
Cotgrave Sewage Treatment Work	Woodgate Lane, Cotgrave	Sewage Treatment Works	-	Operational
Cropwell Bishop Sewage Treatment Works	Cropwell Butler Road, Cropwell Bishop	Sewage Treatment Works	-	Operational
East Bridgford Sewage Treatment Works	Trent Lane, East Bridgford	Sewage Treatment Works	-	Operational
East Leake Sewage Treatment Works	West Leake Road/Gotham Road, East Leake	Sewage Treatment Works	-	Operational
EMERGE Facility	Ratcliffe on Soar Power Station, Nottingham	Energy Recovery	-	Permitted
Gamston Depot	Gamston Lings Bar Road, Gamston	Transfer	-	Inactive
Gotham Sewage Treatment Works	Moor Lane, Gotham	Sewage Treatment Works	-	Operational

Site Name	Location	Site Category	Estimated operational capacity	Status
Granby Sewage Treatment Works	Plungar Road, Granby	Sewage Treatment Works	-	Operational
Hawksworth Sewage Treatment Works	Thoroton Road, Hawksworth	Sewage Treatment Works	-	Operational
Biomass Plant	The Sawmill, Fosse Way, Windmerpool	Energy Recovery	52,060tpa	Operational
John Brooks Sawmills (composting)	The Fosseway, Windmerpool	Recycling	57,574tpa	Operational
Keyworth Sewage Treatment Works	Bunny Lane, Keyworth	Sewage Treatment Works	-	Operational
Kingstone Brook Farm	Thorpe in the Glebe, Wysall	Recycling	21,382tpa	Operational
Kinoulton Sewage Treatment Works	Off Hickling Road, Kinoulton	Sewage Treatment Works	-	Operational
Kneeton Sewage Treatment Works	Slacks Lane, Kneeton	Sewage Treatment Works	-	Operational
Langar ATF	Langar North Trading Estate, Harby Road, Langar	Recycling	7,358tpa	Operational
Langar Sewage Treatment Works	The Limes, Muster Road, Langar	Sewage Treatment Works	-	Operational
Lodge On the Wolds Farm	A46 Fosse Way, Cotgrave	Recycling	46,261tpa	Operational
Mass Skip Hire Ltd	Langar North Trading Estate, Harby Road, Langar	Transfer	-	Inactive
Merrivale Farms	Merrivale Farms, Works Lane, Barnstone	Anaerobic Digestion	2,082tpa	Operational
Owthorpe Sewage Treatment Works	Kinoulton Lane, Owthorpe	Sewage Treatment Works	-	Operational
Radcliffe on Trent Sewage Treatment Works	Lees Barn Road, Radcliffe on Trent	Sewage Treatment Works	-	Operational
Samworth Farms/ Stragglethorpe AD Plant	Stragglethorpe Grain Store, Cropwell Bishop	Anaerobic Digestion		Operational

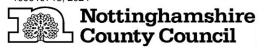
Site Name	Location	Site Category	Estimated operational capacity	Status
Screveton Sewage Treatment Works	Hawksworth Road, Screveton	Sewage Treatment Works	-	Operational
Shelton Sewage Treatment Works	Land north of Main Road, Shelton	Sewage Treatment Works	-	Operational
Sherwood Farms	Stragglethorpe Road, Holme Pierrepont	Composting	4,374tpa	Operational
Sutton Bonnington Sewage Treatment Works	Station Road, Kingston upon Soar	Sewage Treatment Works	-	Operational
Sutton cum Granby Sewage Treatment Works	Sutton Lane, Sutton Cum Granby	Sewage Treatment Works	-	Operational
Thoroton Sewage Treatment Works	Main Street, Thoroton	Sewage Treatment Works	-	Operational
Thrumpton Sewage Treatment Works	Church Lane, Thrumpton	Sewage Treatment Works	-	Operational
Tithby Sewage Treatment Works	Cropwell Road, Tithby	Sewage Treatment Works	-	Operational
West Bridgford Household Waste Recycling Centre	Rugby Road,West Bridgford	Transfer	10,458tpa	Operational
Winking Hill	Ratcliffe on Soar Ash Disposal, Ratcliffe on Soar, Nottingham	Landfill (restricted user)	760,387m3 remaining	Operational

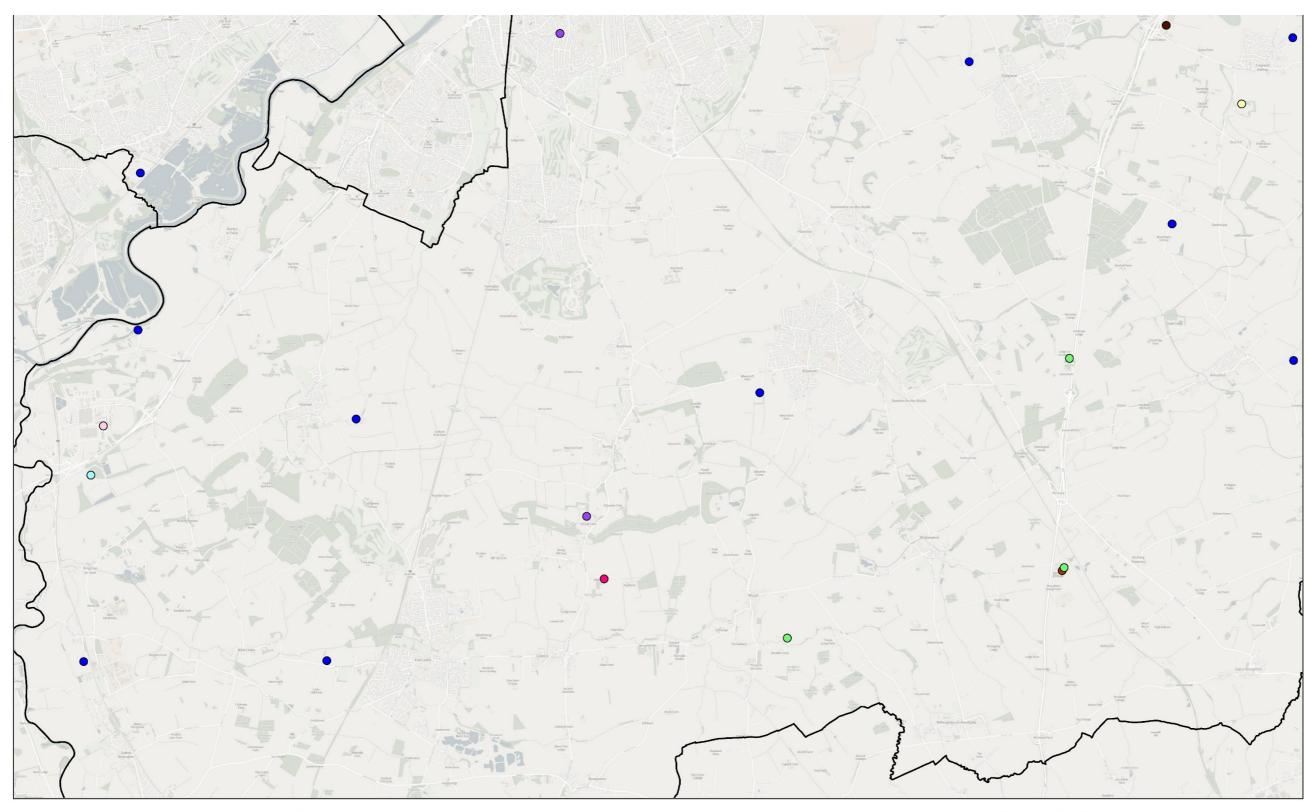
Legend for the following maps for each District/ Borough

- Recycling-inactive
- Recycling-active
- Treatment-inactive
- Treatment-active
- Restricted landfill
- Restricted landfill
- Deposit to land recovery- permitted
- Deposit to land recovery- inactive
- Deposit to land recovery- active
- Non Hazardous Landfill
- Inert Landfill- permitted
- Inert Landfill- inactive
- Inert Landfill- active
- Transfer- inactive
- Transfer- permitted
- Transfer- active
- Composting
- Anaerobic digestion
- Energy recovery- permitted
- Energy recovery- active
- Sewage Treatment Works



This map is based upon Ordnance Survey material with the permission of Ordnance Survey on behalf of the Controller of Her Majesty's Stationery Office © Crown copyright. Unauthorised reproduction infringes Crown copyright and may lead to prosecution or civil proceedings. 100019713, 2024





This map is based upon Ordnance Survey material with the permission of Ordnance Survey on behalf of the Controller of Her Majesty's Stationery Office © Crown copyright. Unauthorised reproduction infringes Crown copyright and may lead to prosecution or civil proceedings. 100019713, 2024



Date: 31/01/2024